

Norfolk Minerals and Waste Local Plan Review

Draft Habitats Regulations Assessment – Test of Likely Significant Effects

Regulation 105 of the Conservation of Habitats and Species Regulations 2017

May 2018



Norfolk Minerals and Waste Local Plan Review

Draft Habitats Regulations Assessment –

Test of Likely Significant Effects

Regulation 105 of the Conservation of Habitats and Species Regulations 2017

May 2018

Mr T McCabe – Executive Director Community and Environmental Services Norfolk County Council Martineau Lane Norwich NR1 2SG

www.norfolk.gov.uk



If you need this document in large print, audio, braille, an alternative format or in a different language please contact Norfolk County Council 0344 800 8020 or 18001 0344 8008011 (texphone) and we will do our best to help.

Contents

		page
Summ	iary	4
1.	Introduction	6
	1.1 Norfolk Minerals and Waste Local Plan Review	6
	1.2 Legislative Framework	6
	1.3 Scope of the work	8
	1.4 Methodology	8
	1.5 Zone of Influence	9
	1.6 Designated sites within the Zone of Influence	10
	1.7 Consultation	11
2.	Screening Matrix	12
	2.1 Screening of Minerals and Waste Planning Policies	12
	2.2 Screening of proposed mineral extraction sites and areas of search	21
3.	Summary of Task 1 and Recommendations for Task 2	49
Apper	ndix A Designated Sites and Qualifying Features	54
	ndix B Maps of Designated sites, Hydrological Catchment, and mpact risk Zones	63
	Legend	64
	Part 1 – designated sites and hydrological catchment maps	65
	Part 2 – SSSI Impact Risk Zone maps	77
ACRON	NYMS AND ABBREVIATIONS	
AA	Appropriate Assessment	
M&WL	LPR Minerals and Waste Local Plan Review	
LSE	Likely Significant Effect	
NLSE	No Likely Significant Effect	
SAC	Special Area of Conservation	
SPA	Special Protection Area	
SSSI	Site of Special Scientific Interest	

- TOLS Test of Likely Significance
- Zol Zone of Influence

3

Summary

Background

The Minerals and Waste Local Plan Review covers the period to the end of 2036. The Initial Consultation document on the M&WLPR includes a draft vision and strategic objectives for minerals and waste development over the plan period. It includes a forecast of the quantities of minerals and waste to be planned for over the period to the end of 2036 and a spatial strategy for the location of new minerals extraction and waste management developments. It also includes proposed policies to be used in the determination of planning applications for minerals extraction and associated development and for waste management facilities. The M&WLPR includes proposed criteria based policies for the location of waste management facilities. All of the proposed policies contained in the 'Initial Consultation' document are subject to this HRA Task 1 screening process.

The M&WLPR will also allocate sites and areas for future mineral extraction during the plan period. 41 specific sites for future sand and gravel extraction, one site for carstone extraction and three sites for silica sand extraction have been proposed by landowners and mineral extraction companies. In addition, Norfolk County Council has defined four areas of search for future silica sand extraction. The proposed specific sites and areas for mineral extraction have been assessed against environmental, transport, landscape, historic environment and amenity constrains. The result of this assessment was an initial conclusion, by planning officers at Norfolk County Council, on the suitability of sites for future mineral extraction during the plan period. Only the 33 sites and areas considered suitable for extraction in the initial conclusions contained in the 'Initial Consultation' document are subject to this HRA Task 1 screening process.

The Conservation of Habitats and Species Regulations 2017 came into force on 30 November 2017 and consolidate the Conservation of Habitats and Species Regulations 2010 with subsequent amendments. These Regulations transpose Council Directive 92/43/EEC, on the conservation of natural habitats and of wild fauna and flora (EC Habitats Directive), into national law. Under this legislation assessment is required where a land use plan not directly connected with or necessary to the management of the European site is likely to have a significant effect upon a European site (either alone or in combination with other plans or projects).

Regulation 105 (4) states that "In the light of the conclusions of the assessment, and subject to regulation 107 (considerations of overriding public interest), the plan-making authority must give effect to the land use plan only after having ascertained that it will not adversely affect the integrity of the European site".

The objective of this report is to act as a Task 1 screening exercise to identify any likely significant effects upon the Special Protection Areas (SPA), Special Areas for Conservation (SAC) and Ramsar designated sites.

The screening exercise is a high-level review of the potential impacts arising from the implementation of the Norfolk Minerals and Waste Local Plan Review. Only mineral sites within 5km of a European and/or Ramsar designated site are included in the screening matrix table and assessed because the potential impacts of mineral extraction on designated sites are not expected to occur over a distance greater than 5km and the Impact

Risk Zones defined by Natural England for the SSSIs that form part of the European sites do not extend further than 5km from the boundary of any European site.

Summary and Recommendations for Task 2

Following the review of the proposed policies within the Initial Consultation document of the M&WLPR, there were no policies identified which could result in likely significant effects on a European designated site.

Following the review of the mineral extraction sites within the Initial Consultation document where the initial conclusion is that the sites are suitable to allocate for future extraction, one site has been identified which could potentially result in likely significant effects on a European designated site.

Breckland SPA: MIN 204 (Feltwell) – uncertain effects alone and in-combination, were identified for all features of the SPA.

Based on this assessment, site MIN 204 must go through a Task 2 Appropriate Assessment. At this stage, impacts are re-evaluated, a more detailed assessment is conducted and appropriate mitigation measures are proposed, if needed.

Although mineral extraction at site MIN 71 (Holt) has the potential to result in likely significant effects on the Norfolk Valley Fens SAC, a Task 2 Appropriate Assessment was carried out on this site in 2011 which concluded that, subject to restricting mineral extraction to dry working above the water table and other mitigation measures regarding dust and runoff, then no adverse effects are expected on the integrity of the SAC.

The remaining designated sites are considered sufficiently distant from the proposed mineral extraction sites that likely impacts are not considered significant.

Developers wanting to extract mineral from specific sites or land within a preferred area or area of search contained in the Norfolk Minerals and Waste Local Plan Review will still need to apply for and be granted planning permission before mineral extraction can take place. Planning permissions are often granted subject to conditions to mitigate potential adverse impacts from site operations.

1. Introduction

1.1 Norfolk Minerals and Waste Local Plan Review

The Minerals and Waste Local Plan Review covers the period to the end of 2036. The Initial Consultation document on the M&WLPR includes a draft vision and strategic objectives for minerals and waste development over the plan period. It includes a forecast of the quantities of minerals and waste to be planned for over the period to the end of 2036 and a spatial strategy for the location of new minerals extraction and waste management developments. It also includes proposed policies to be used in the determination of planning applications for minerals extraction and associated development and for waste management facilities.

The M&WLPR includes proposed criteria based policies for the location of waste management facilities. Waste management facilities include facilities for the transfer and treatment of inert, non-hazardous and hazardous wastes; household waste recycling centres, composting, anaerobic digestion, recycling, residual waste treatment, landfill, and water recycling centres. All of the proposed policies contained in the 'Initial Consultation' document are subject to this HRA Task 1 screening process.

The M&WLPR will also allocate sites and areas for future mineral extraction during the plan period. Minerals sites produce the aggregates and raw materials used mainly by the construction industry. Primary aggregates are comprised of naturally occurring materials such as sand and gravel, which are the main product to be extracted from most of the proposed sites. 41 specific sites for future sand and gravel extraction, one site for carstone extraction and three sites for silica sand extraction have been proposed by landowners and mineral extraction companies. In addition, Norfolk County Council has defined four areas of search for future silica sand extraction. The proposed specific sites and areas for mineral extraction have been assessed against environmental, transport, landscape, historic environment and amenity constrains. The result of this assessment was an initial conclusion, by planning officers at Norfolk County Council, on the suitability of sites for future mineral extraction during the plan period. Only the 33 sites and areas considered suitable for extraction in the initial conclusions contained in the 'Initial Consultation' document are subject to this HRA Task 1 screening process.

The Norfolk Minerals and Waste Local Plan Review is planned to be adopted by the end of 2020 and will operate until the end of 2036, with the purpose to plan for mineral extraction and associated development, and waste management facilities in the most sustainable way, that minimise potential adverse impacts.

1.2 Legislative Framework

The Conservation of Habitats and Species Regulations 2017 came into force on 30 November 2017 and consolidate the Conservation of Habitats and Species Regulations 2010 with subsequent amendments. These Regulations transpose Council Directive 92/43/EEC, on the conservation of natural habitats and of wild fauna and flora (EC Habitats Directive), into national law. Under this legislation assessment is required where a land use plan not directly connected with or necessary to the management of the European site is likely to have a significant effect upon a European site (either alone or in combination with other plans or projects). Regulation 105 (4) states that "In the light of the conclusions of the assessment, and subject to regulation 107 (considerations of overriding public interest), the plan-making authority must give effect to the land use plan only after having ascertained that it will not adversely affect the integrity of the European site".

European designated sites, include Special Protection Areas and Special Areas for Conservation. Special Protection Areas (SPAs) are sites classified in accordance with Article 4 of the EC Directive on the conservation of wild birds (2009/147/EC) (the codified version of Council Directive 79/409/EEC as amended), more commonly known as the Birds Directive. They are classified for rare and vulnerable birds, listed in Annex I of the Birds Directive, and for regularly occurring migratory species. Regulation 10 of the 2017 Regulations requires local authorities to exercise their functions (including town and country planning functions) so as to comply with the Birds Directive.

Special Areas for Conservation (SACs) are classified in accordance with EC Directive 92/43/EEC on the Conservation of Natural Habitats of Wild Flora and Fauna (the Habitats Directive). Article 3 of this Directive requires the establishment of a European network of important high-quality conversation sites that will make a significant contribution to conserving the 189 habitat types and 788 species identified in Annexes I and II of the Directive.

Ramsar sites are sites qualifying under the International Convention on Wetlands of International Importance, 1971, known as the Ramsar Convention (amended by the Paris Protocol, 1992). Ramsar sites are not protected in UK law by the Birds and Habitats Directives; however parliament has decreed that, unless otherwise specified, procedures relating to SPAs and SACs will also apply to Ramsar sites. This was reiterated in the National Planning Policy Framework (DCLG, 2012).

In assessing whether a plan may affect a Nature 2000 site, it is important to recognise that the assessment should be appropriate to the likely scale, importance and impact of the development. A key outcome of the Appropriate Assessment is to identify whether the integrity of the European designated site may be affected by the plans, and whether the conservation status of the primary interest features of the site could be impacted. An adverse effect on the integrity of the site is one that prevents the site from maintaining the same contribution to favourable status for the relevant feature or features, as it did when the site was qualifying. Only where a plan or project can be determined by the plan-making authority as not having an adverse effect on site integrity can it be allowed to proceed. The favourable conservation status of the site is defined through the site's conservation objectives and it is against these objectives that the effects of the plan or project must be assessed.

When plans and projects are being formulated, it is not always clear whether an Appropriate Assessment is required or not. Rather than undertaking a detailed Appropriate Assessment a "Task 1 Appropriate Assessment: Test of Likely Significance" can be undertaken to identify whether or not an Appropriate Assessment is required (see Figure 1.1 for the different stages in the Appropriate Assessment process). A Test of Likely Significance also identifies whether the plan or project has the potential to impact on a European designated site.

1.3 Scope of the Work

The purpose of this report is to provide the plan-making authority with the necessary information to assess the potential for the Norfolk Minerals and Waste Local Plan Review to affect the European designated sites within or adjacent to the planning area. This assessment considers all of the proposed policies that are contained in the Initial Consultation document on the Minerals and Waste Local Plan Review. Only the 33 sites and areas considered suitable for extraction in the initial conclusions contained in the 'Initial Consultation' document are subject to this HRA Task 1 screening process. The other sites proposed for sand and gravel extraction that are considered to be unsuitable for extraction in the 'Initial Consultation' document have not been included in this assessment.

The objectives of this report are:

1. To act as a Task 1 screening exercise to identify any likely significant impacts upon the SAC, SPA and Ramsar designated sites. If the proposed policy or site for mineral extraction is considered likely to have the potential to affect the designated sites, then a more detailed Task 2 Appropriate Assessment is required to consider what the impacts may be, and whether they are likely to affect the condition and integrity of each designated site. This screening is a high level review because details regarding specific site operations at this stage are limited.

Developers wanting to extract mineral from specific sites or land within a preferred area or area of search contained within the Norfolk Minerals and Waste Local Plan Review will still need to apply for and be granted planning permission before mineral extraction can take place. Planning permissions are often granted subject to conditions to mitigate potential adverse impacts from site operations.

1.4 Methodology

The Habitats Regulations Assessment is undertaken in a series of Tasks that correspond with the Article 6 Assessments prescribed by the Habitats Directive. The outcome of each task determines whether further stages in the process are required. There are four key stages in the HRA process. These are set out in Table 1.1 below:

Task One –Screening	This identifies there will any potential effects on the	
	European Designated sites and considers whether or not the	
	effects are likely to be significant.	
Task Two – Appropriate	This stage considers the impact on the integrity of a	
Assessment	European site/s of the project or plan, either alone or in-	
	combination with other projects or plans, with respect to the	
	site's structure and function and its conservation objectives.	
Task Three – Assessment	If the mitigation measures prescribed at Stage 2 cannot	
of Alternative Solutions	avoid adverse impacts on the integrity of a European site,	
	this process examines alternative ways of achieving the	
	objectives of the project or plan that avoid adverse impacts	
	on the integrity of the European site.	
Task Four – Assessment	If no suitable alternatives are available, this stage requires an	
where no alternative	assessment of compensatory measures where, in the light of	

solutions exist and where the assessment of Imperative Reasons or Overric		
adverse impacts remain	Interest (IROPI), it is deemed that the project or plan cannot	
	go ahead.	

The Task 1 Appropriate Assessment has been formulated using the following approach:

- A review of all of the European designated sites and Ramsar sites, their qualifying features and the vulnerability of the qualifying features to disturbance within the Zone of Influence of the Local Plan;
- A review of the Minerals and Waste Local Plan Review and the likely effects of the Minerals and Waste Local Plan Review on the designated sites and their qualifying features;
- The identification and mapping of sites and areas of search near to European designated sites and Ramsar sites within which any development could have the potential to affect designated sites;
- The production of a screening matric in accordance with Appropriate Assessment procedural guidelines to identify potential significant effect, and;
- Where applicable, make recommendations for Task 2 Appropriate Assessment and determine if further information is required to assess potential likely effects.

Tables that summarise the test of likely significance process, in accordance with EU guidance, are presented in Section 3.

At the Task 1 Habitats Regulations Assessment stage it was only reasonably practical to present the potential effects at the proposed site – qualifying feature level (see Section 2). However, both attributes and targets were considered when reviewing the potential effects and in formulating the screening matrix.

Definitions for the conservations status, integrity and significance used in this report are in accordance with EU guidance (see Table 1.2).

1.5 Zone of Influence

Plans and/or projects have the potential to impact on designated sites beyond the confines of the individual sites themselves. Potential impacts should be investigated which occur within the zone of influence (ZoI) which arises during the whole lifespan of the proposed development or plan. The potential zone of influence is defined as:

- Areas directly within the land take for the proposed development or plans;
- Areas which will be temporarily affected;
- Areas likely to be impacted by hydrological disruption, and;
- Areas where there is a risk of pollution and noise disturbance.

The Zone of Influence considered in the Task 1 'Test of Likely Significant Effects' for the Norfolk Minerals and Waste Local Plan Review is the area within 5km of Norfolk. To assess in-combination impacts, the Local Plans of all planning authorities win which the potentially affected designated sites are located, have been assessed.

Table 1.2: Conservation status, integrity and significance

Status	Description		
Favourable	When the population is maintaining itself on a long-term basis as a		
conservation	viable component of its natural habitat, the natural range of the		
status – species	species is neither being reduced nor is likely to be reduced for the		
	foreseeable future, and there is and will probably continue to be a		
	sufficiently large habitat to maintain its population on a long-term		
	basis.		
Favourable	When its natural range and area it covers within that range are stable		
conservation	or increasing, and the species structure and function which are		
status – habitats	necessary for its long-term maintenance exist and likely to continue to		
	exist for the foreseeable future, and the conservation status of its		
	typical species is favourable.		
Integrity of a	The integrity of a site is the coherence of its ecological structure and		
site	function, across its whole area that enables it to sustain the habitat,		
	complex of habitat and/or the levels of population of the species for		
	which it is classified.		
Significant	A significant effect is defined when a plan or project is likely to		
effect	undermine the site's conservation objectives. Note that a significant		
	effect cannot be excluded on the basis of objective information.		
	A significant effect on a bird population is defined when a plan or		
	project is likely to undermine at least 1% or more of the relevant		
	population (biogeographical, national, SAC/ SPA/ Ramsar site).		

1.6 Designated sites within the Zone of Influence

Sites to be includes in this assessment are located within 5km of Norfolk and include:

Breckland SPA/SAC **Breydon Water SPA/Ramsar** Broadland SPA/Ramsar North Norfolk Coast SPA/SAC/Ramsar Great Yarmouth North Denes SPA Ouse Washes SPA/SAC/Ramsar The Wash SPA/Ramsar Norfolk Valley Fens SAC **Overstrand Cliffs SAC** Paston Great Barn SAC **River Wensum SAC** The Broads SAC Ouse Washes SPA/SAC/Ramsar Roydon Common and Dersingham Bog SAC The Wash and North Norfolk Coast SAC Waveney and Little Ouse Valley Fens SAC Winterton – Horsey Dunes SAC Haisborough, Hammond and Winterton SAC **Outer Thames Estuary SPA**

Redgrave and South Lopham Fens Ramsar Roydon Common Ramsar Dersingham Bog Ramsar

Designated sites locations are shown in Appendix A

1.7 Consultation

Consultation with stakeholders is a key component of the Appropriate Assessment process. Under the AA guidance consultation with Natural England, where there is the potential for a project or plan to potentially impact on a European designated site, is mandatory. Natural England will therefore be formally consulted on the Task 1 TOLS, in addition to other statutory and non-statutory consultees, such as the Environment Agency.

2. Task 1 Screening

2.1 HRA Task 1 Screening of Minerals and Waste Planning Policies

The screening exercise is a high-level review of the potential impacts arising from the implementation of the Norfolk Minerals and Waste Local Plan Review. This assessment considers all of the proposed policies that are contained in the Initial Consultation document on the Minerals and Waste Local Plan Review.

The following screening matrix of the minerals and waste planning policies makes a number of references to Policies MW2 and MW5, therefore the proposed wording for Policy MW2 and MW5 are detailed below for information:

Proposed wording for Policy MW2: Development Management Criteria

Proposals for minerals development and/or waste management development will be permitted where it can be demonstrated that the development would not have an unacceptable impact (including cumulative impact in combination with other existing or permitted development) on:

a. Local amenity and health (including noise levels, odour, air quality, dust, litter, light pollution and vibration);

b. The quality of surface waterbodies and groundwater, with particular regard to preventing the deterioration of their existing status, and the quantity of water for resource purposes within water bodies;

c. The capacity of existing drainage systems;

d. Pluvial and fluvial flood risk;

e. The best and most versatile agricultural land;

f. Aircraft safety due to the risk of bird strike and/or building height and position;

g. The safety and capacity of the road and any other transport network;

h. The appearance, quality and character of the landscape, countryside and visual environment and any local features that contribute to its local distinctiveness;

i. Public Open Space, the definitive Public Rights of Way network and outdoor recreation facilities;

j. Land stability;

k. The natural and geological environment (including internationally, nationally or locally designated sites and irreplaceable habitats);

I. The historic environment, including heritage and archaeological assets and their settings; and m. The character and quality of the area, in which the development is situated, through poor design.

Where appropriate, enhancement of the environment would be sought, including, but not exclusively, the enhancement of the Public Rights of Way Network, creation of recreation opportunities and enhancement of the natural, historic and built environment and surrounding landscapes.

Proposed wording for Policy MW5: The Brecks Protected Habitats and Species

The Council will require suitable information to be provided to enable it to undertake a Habitats Regulations Assessment of all proposals for development that are likely to have a significant effect on the Breckland Special Protection Area (SPA), which is classified for its populations of Stone Curlew, Woodlark and Nightjar, and/or Breckland Special Area of Conservation (SAC) which is designated for its heathland habitats. Development will only be permitted where it can be demonstrated that the proposal will not adversely affect the integrity of the SPA or SAC.

Stone Curlew

A buffer zone has been defined (indicated in red hatching on Map 2) that extends 1,500m from the edge of those parts of the SPA that support or are capable of supporting Stone Curlew, where new built development would be likely to significantly affect the SPA population. A buffer zone has also been defined (indicated in orange hatching on Map 2) that extends 1,500 metres around areas that have a functional link to the SPA, because they support Stone Curlew outside, but in close proximity to the SPA boundary, within which new built development would be likely to significantly affect the SPA population.

Built development within the SPA boundary, or located less than 1,500m away from the SPA boundary or identified areas that have a functional link (see Map 2) will not normally be permitted.

Where a proposed building is outside the SPA but within 1,500m of the SPA boundary or identified areas that have a functional link (see Map 2), there may be circumstances where a project level Habitats Regulations Assessment is able to demonstrate that the proposal will not adversely affect the integrity of the SPA.

Circumstances where the proposal is able to conclusively demonstrate that it will not result in an adverse effect on Breckland SPA may include where the proposal is:

• More than 1,500m away from potential stone curlew nesting sites inside the SPA (these are those parts of the SPA that are also designated as Breckland Farmland SSSI);

• A new building that will be completely masked from the SPA by existing built development;

• A proposed re-development of an existing building that would not alter its footprint or increase its potential impact.

Woodlark and Nightjar

Built development within 400m of the SPA that support, or are capable of supporting Woodlark and/or Nightjar will not normally be permitted.

The Council will consider the need for a Habitats Regulations Assessment to determine the implications of development on Nightjar and Woodlark on a case by case basis, depending on the location and nature of the proposal.

HRA Task 1 Test of Likely Significant Effects Screening Matrix of Minerals and Waste Planning Policies

Key:

No LSE – No Likely Significant Effect

LSE – Likely Significant Effect on the site's conservation objectives requiring modification of policy, rejection of policy or undertake Task 2 Appropriate Assessment Uncertain – cannot determine if NLSE or LSE (see above) so may require modification of policy, rejection or policy or undertake a Task 2 Appropriate Assessment

Policy	Description	Likely Significant Effect Alone or in- combination?
General Policies		
MW1: Presumption in favour of sustainable development	A general policy that how applications will be determined in accordance with sustainable development in line with the NPPF.	No LSE – a high level policy without any indication of the direction, quantum or nature of growth
MW2: Development management criteria	A criteria based policy that details the issues that will be taken into account when reaching a decision on a particular planning application to ensure that permitted sites represent sustainable development. The policy lists the issues that a development should not have an unacceptable adverse impact on.	No LSE – Policy does not promote growth in any particular location. The policy includes a requirement for it to be demonstrated that developments would not have an unacceptable impact (including cumulative impact) on the natural environment, including internationally designated sites.
MW3: Transport	Criteria for minerals and waste development to meet regarding transport impacts and assessments.	No LSE – Policy does not promote growth in any particular location. Policy requires development to not generate unacceptable impacts on air quality, to reduce car travel to site and to consider the potential for non-HGV transport of materials.
MW4: Climate change adaption and mitigation	Criteria for minerals and waste development to meet in their construction and operation, to minimise their potential contribution to climate change, incorporate energy and water efficient design strategies and be adaptable to future climatic conditions.	No LSE – Policy does not promote growth. The purpose of the policy is to reduce the contribution to climate change from minerals and waste development whilst also adapting to its potential effects and includes measures that developments should include.
MW5: The Brecks protected habitats and species	Protection of the Brecks protected habitats and species from inappropriate minerals and waste development.	No LSE – Policy does not promote growth. The purpose of the policy is to protect the Brecks from inappropriate minerals and waste development. New built development is not permitted within 1.5km of the edge of the Breckland SPA,

Policy	Description	Likely Significant Effect Alone or in- combination?
MW6: Agricultural soils	Protection of the Best and Most Versatile agricultural soils.	or areas that have a functional link to the SPA, unless it can be demonstrated in an appropriate assessment that the development would not adversely affect the integrity of the SPA. No LSE – Policy does not promote growth. The purpose of the policy is to protect BMV agricultural land.
Wasta Managamant Crasi	fia Dolizioa	
Waste Management Speci WP1: Waste management capacity to be provided	This policy contains the quantum of waste that is forecast to need to be managed over the Plan period to 2036: A maximum of 484,000 tonnes per annum of Local Authority Collected Waste. A maximum of 1,620,000 tpa of commercial and industrial waste. A maximum of 1,311,000 tpa of inert waste. A maximum of 46,000 tpa of hazardous waste.	No LSE – The policy does not promote growth in any particular location. The Policy contains the quantum of waste that is forecast to need to be managed over the Plan period. Any land use impacts would arise through the provision of new or enhanced waste management facilities to manage this waste. However, the policy states that sufficient capacity currently exists to meet the growth forecast in waste arisings. Any planning applications that come forward for new or enhanced waste management facilities will need to be determined in accordance with the Plan which includes compliance with Policy MW2. Any facilities proposed in proximity to the Breckland SPA would also need to be determined in accordance with Policy MW5.
WP2: Spatial Strategy for waste management facilities	This policy contains the spatial strategy for the location of new waste management facilities. Facilities should be located within 5 miles of at least one of Norfolk's urban areas or main towns and be accessible via appropriate transport infrastructure. A more flexible approach is taken to the location of agricultural waste treatment facilities, windrow composting facilities, small scale local facilities, water recycling centres and pumping stations.	No LSE – The policy requires waste management facilities to be located within 5 miles of at least one of Norfolk's urban areas or main towns, which are: Norwich, King's Lynn, Thetford, Attleborough, Great Yarmouth, Gorleston-on-Sea, Aylsham, Cromer, Dereham, Diss, Downham Market, Fakenham, Harleston, Holt, Hunstanton, North Walsham, Swaffham, Watton, Wymondham. Therefore there is the potential that a waste management facility located in accordance with this policy could be within the Impact Risk Zone of a SSSI which is also designated as a SPA, SAC or Ramsar site. Waste management facilities could potentially have adverse impacts on

Policy	Description	Likely Significant Effect Alone or in- combination?
		designated sites in terms of noise, dust, air quality, lighting and water pollution. However, these impacts could be mitigated through the design and operation of sites and all planning applications for waste management facilities will need to be determined in accordance with the plan which includes compliance with Policy MW2. Any proposals in proximity to the Breckland SPA will also need to be determined in accordance with Policy MW5.
WP3: Land uses	This policy details the types of	No LSE – Policy does not promote growth
potentially suitable for waste management facilities	land that are considered suitable in principle for waste management facilities, including existing waste management facilities, land in or allocated for B8 or B2 use classes, previously- developed land and land within or adjacent to agriculture and forestry buildings.	in any particular location. Criteria based policy only. Requires compliance with Policy MW2.
WP4: Recycling or	Criteria based policy for the	No LSE – Policy does not promote growth
transfer of inert and CD&E waste	location of facilities for the recycling or transfer of inert and CD&E waste.	in any particular location. Criteria based policy only. Requires compliance with Policy MW2.
WP5: Waste Transfer	Criteria based policy for the	No LSE – Policy does not promote growth
stations, materials	location of waste transfer	in any particular location. Criteria based
recycling facilities, ELV	stations, MRFs, ELV and WEEE	policy only.
facilities and WEEE recovery facilities	facilities.	Requires compliance with Policy MW2.
WP6: Transfer, storage, processing and treatment of hazardous waste	Criteria based policy for the location of facilities for the transfer, storage processing and treatment of hazardous waste	No LSE – Policy does not promote growth in any particular location. Criteria based policy only. Requires compliance with Policy MW2.
WP7: Household waste	Criteria based policy for the	No LSE – Policy does not promote growth
recycling centres	location of household waste recycling centres.	in any particular location. Criteria based policy only. Requires compliance with Policy MW2.
WP8: Composting	Criteria based policy for the location of composting facilities.	No LSE – Policy does not promote growth in any particular location. Criteria based policy only. Requires compliance with Policy MW2
WP9: Anaerobic digestion	Criteria based policy for the location of anaerobic digestion facilities.	No LSE – Policy does not promote growth in any particular location. Criteria based policy only. Requires compliance with Policy MW2.

Policy	Description	Likely Significant Effect Alone or in- combination?
WP10: Residual waste treatment facilities	Criteria based policy for the location of residual waste treatment facilities.	No LSE – Policy does not promote growth in any particular location. Criteria based policy only. Requires compliance with Policy MW2.
WP11: Disposal of inert waste by landfill	Criteria based policy for the location of sites for the disposal of inert waste by landfill.	No LSE – Policy does not promote growth in any particular location. Criteria based policy only. Requires compliance with Policy MW2. No LSE
WP12: Non-hazardous and hazardous waste landfills	Criteria based policy for the location of sites for non- hazardous and hazardous waste landfills.	No LSE – Policy does not promote growth in any particular location. Criteria based policy only. Requires compliance with Policy MW2.
WP13: Landfill mining and reclamation	Criteria based policy for determining proposals for landfill mining or excavation.	No LSE – Policy does not promote landfill mining or excavation in any particular location. Criteria based policy only. Requires compliance with Policy MW2.
WP14: Water Recycling Centres	Criteria based policy for the location of sites for water recycling centres.	No LSE – Policy does not promote growth in any particular location. Criteria based policy only. Requires compliance with Policy MW2.
WP15: Whitlingham Water Recycling Centre	Criteria based policy to encourage Anglian Water to develop and agree a longer term vision for Whitlingham WRC and to ensure development proposals will not have adverse amenity, traffic, landscape or flood risk impacts.	No LSE – Policy is regarding the approach to future development at an existing water recycling centre. Policy WP14 above would also apply to any proposed development at Whitlingham WTC. Policy WP14 requires compliance with Policy MW2.
WP16: Design of waste management facilities	Criteria for waste management facilities to meet in their design, including measures to protect, preserve and where practicable enhance the natural environment.	No LSE – Policy does not promote growth in any particular location. Criteria based policy only. Encourages facilities to incorporate measures to protect, preserve and where practicable enhance the natural environment.
WP17: Safeguarding of waste management facilities	Policy to safeguard existing waste management facilities and water recycling centres from incompatible development.	No LSE – Policy is safeguarding existing facilities and does not promote growth.
Minerals Specific Policies		
MP1: Minerals extraction	The policy contains the quantum of mineral resources to be allocated as specific sites or areas: to deliver 23,063,560 tonnes of sand and gravel, 480,000 tonnes of carstone, and 12,380,000 tonnes of silica sand over the Plan period to 2036.	No LSE – The policy promotes growth, but not in any particular location. The mineral resource include areas within the Impact Risk Zone for SSSIs which are also designated as SPAs, SACs or Ramsar sites. Mineral extraction could potentially have adverse impacts on designated sites due to noise, dust, air quality, lighting, habitat loss, habitat damage, impacts to water

Policy	Description	Likely Significant Effect Alone or in- combination?
		quality and water resources. However, some of these impacts could be mitigated through the design and operation of sites and all planning applications for mineral extraction sites will be determined in accordance with the relevant policies of the plan, which includes Policy MW2. Proposed sites located in proximity to the Breckland SPA will also need to comply with Policy MW5. The individual sites proposed to be allocated for mineral extraction during the plan period have also been subject to a Test of Likely Significant Effects.
MP2: Spatial strategy for minerals extraction	The policy contains the spatial strategy for mineral extraction within the resource areas for sand and gravel, carstone and silica sand. Sand and gravel and carstone sites should be located within 10 miles of one of Norfolk's urban areas or main towns and /or be well-related to one of these urban areas or main towns via appropriate transport infrastructure. The methodology for defining areas of search for silica sand extraction is defined.	No LSE – The policy requires mineral extraction sites to be located within 10 miles of one of Norfolk's urban areas or main towns which are: Norwich, King's Lynn, Thetford, Attleborough, Great Yarmouth, Gorleston-on-Sea, Aylsham, Cromer, Dereham, Diss, Downham Market, Fakenham, Harleston, Holt, Hunstanton, North Walsham, Swaffham, Watton, Wymondham. Therefore there is the potential that a mineral extraction site located in accordance with this policy could be within an Impact Risk Zone for a SSSI that is also designated as a SPA, SAC or Ramsar site. Mineral extraction could have impacts on designated sites due to noise, dust, air quality, lighting, habitat loss, habitat damage, impacts to water quality and water resources. However, some of these impacts could be mitigated through the design and operation of sites and all planning applications for mineral extraction sites will be determined in accordance with the relevant policies of the plan, which includes Policy MW2. Proposed sites located in proximity to the Breckland SPA will also need to comply with Policy MW5. The approach to designating areas of search for silica sand extraction excludes the hydrological catchment for Roydon Common and Dersingham Bog and excludes land within 1km of The Wash

Policy	Description	Likely Significant Effect Alone or in-
		combination?
		SSSI. Therefore, there will be no LSE on
		Roydon Common and Dersingham Bog or
		The Wash from the implementation of
		this policy.
		A Test of Likely Significant Effects has also
		been carried out for each of the areas of
		search proposed to be allocated for silica
		sand extraction which concluded that
		mineral extraction within the areas of
		search would have No LSE.
MP3: Borrow pits	Criteria based policy for	No LSE – Policy does not promote growth
in or borrow pito	applications for borrow pits to	in any particular location. Criteria based
	adhere to.	policy only. Policy requires extraction
	adhere to.	from the site to cause less environmental
		damage than would result from using
		material from an established source of
		supply.
MP4: Agricultural or	Criteria based policy for	No LSE – Policy does not promote growth
potable water reservoirs	applications for water reservoirs	in any particular location. Criteria based
	with incidental mineral extraction	policy only. Requires compliance with
	involving off-site removal of	Policy MW2.
	minerals to adhere to.	
MP5: Core River Valleys	Protection of defined core river	No LSE – Policy does not promote
	valleys from inappropriate	growth. Policy requires mineral
	mineral development.	extraction within a core river valley to
		enhance the biodiversity of the river
		valley, either immediately or on
		restoration.
MP6: Cumulative impacts	The policy details how cumulative	No LSE – The policy does not promote
and phasing of workings	impacts of mineral workings may	growth in any particular location, but
	be considered acceptable if	details how cumulative impacts of
	phased or adequately mitigated.	mineral workings may be considered
		acceptable if phased or adequately
		mitigated. This would be assessed on a
		case by case basis at the planning
		application stage.
MP7: Progressive	The policy requires proposals for	No LSE – Policy does not promote
working, restoration and	mineral workings to be	growth. The purpose of the policy is to
after-use	accompanied by a scheme for the	ensure that proposals for mineral
	phased and progressive working	workings are accompanied by a scheme
	and restoration of the site, with a	for the phased and progressive working
	preference for after-uses	and restoration of the site.
	enhancing Norfolk's biodiversity,	and restoration of the site.
	contributing to Green	
	Infrastructure corridors and/or	
MDQ: Aftercare	creating high-quality landscapes.	No ISE Doliny door not promote
MP8: Aftercare	Measures requiring an aftercare	No LSE – Policy does not promote
	strategy for proposed restoration	growth. The policy is to ensure that
	to agriculture, forestry, amenity	restoration of mineral workings is carried

Policy	Description	Likely Significant Effect Alone or in- combination?
	or ecology after-uses following	out to the required standard for the
	mineral extraction.	proposed afteruse.
MP9: Concrete batching and asphalt plants	Criteria based policy for the location of concrete batching and asphalt plants.	No LSE – Policy does not promote growth in any particular location. Criteria based policy only. Requires compliance with Policy MW2.
MP10: Safeguarding of port and rail facilities, and facilities for the manufacture of concrete, asphalt and recycled materials	Policy to safeguard rail heads, rail links to quarries, wharfage and associated facilities for the storage, handling and processing facilities for the bulk transport of minerals and to safeguard sites for concrete batching, manufacture of coated materials, other concrete products, and the handling, processing and distribution of other aggregates from incompatible development.	No LSE – Policy is safeguarding facilities and does not promote growth in any particular location.
MP11: Mineral	Policy to safeguard existing and	No LSE – Policy is safeguarding existing
Safeguarding Areas and	allocated mineral extraction sites	facilities and the mineral resource from
Mineral Consultation	from incompatible development	inappropriate development. The
Areas	and to safeguard mineral	inclusion of land within a Mineral
	resources from inappropriate	Safeguarding Area does not necessarily
	development proposals that may	mean that planning permission would be
	sterilise the mineral resource.	granted for mineral extraction. Any application for mineral extraction within
		a MSA would be determined in
		accordance with the relevant policies,
		including MW2.
MP12: Energy minerals	Criteria based policy for	No LSE - Policy does not promote growth
	applications for conventional and	in any particular location. Criteria based
	unconventional oil and gas	policy only. Requires development to not
	development to adhere to.	generate unacceptable adverse impacts
		on the environment. There are currently
		no PEDL licences in Norfolk, which would
		be required before any oil or gas
		exploration could take place.

2.2 HRA Task 1 Screening of proposed mineral extraction sites and areas of search

The screening exercise is a high-level review of the potential impacts arising from the implementation of the Norfolk Minerals and Waste Local Plan Review. Only mineral sites within 5km of a European and/or Ramsar designated site are included in the screening matrix table and assessed because the potential impacts of mineral extraction on designated sites are not expected to occur over a distance greater than 5km and the Impact Risk Zones defined by Natural England for the SSSIs that form part of the European sites do not extend further than 5km from the boundary of any European site.

Potential impacts that might occur to European designated sites and features from potential mineral sites are listed below:

- Habitat loss
- Disturbance (including light and noise) from site activities and traffic from heavy vehicles to and from the sites
- Vibration resulting from heavy vehicles
- Dust emissions
- Water runoff from site and from access roads to the site
- Lowering of groundwater and surface water levels due to dewatering

A total of 41 specific sites for future sand and gravel extraction, one site for carstone extraction and three sites for silica sand extraction have been proposed by landowners and mineral extraction companies. In addition, Norfolk County Council has defined four areas of search for future silica sand extraction. The proposed specific sites and areas for mineral extraction have been assessed against environmental, transport, landscape, historic environment and amenity constrains. The result of this assessment was an initial conclusion on the suitability of sites for future mineral extraction during the plan period to 2036. Only the 33 sites and areas considered suitable for extraction in the initial conclusions contained in the 'Initial Consultation' document are subject to this HRA Task 1 screening process and contained in the following tables.

Site	Distance to designated site	Designated site affected
Breckland sites		
MIN 12 Beetley	3.47 km	River Wensum SAC
MIN 13 & MIN 51 Beetley	4.59 km	River Wensum SAC
MIN 13 Beetley	4.54 km	River Wensum SAC
MIN 200 Carbrooke	4.47 km	Norfolk Valley Fens SAC
MIN 35 Quidenham	2.64 km	Norfolk Valley Fens SAC
Broadland sites		
MIN 37 Frettenham & Buxton	4.23 km	The Broads SAC
with Lammas		Broadland SPA / Ramsar
MIN 64 Horstead with	3.39 km	Broadland SPA / Ramsar
Stanninghall		The Broads SAC
MIN 96 Spixworth, Horsham St	2.22 km	The Broads SAC
Faith & Newton St Faith		Broadland SPA /Ramsar
	4.76 km	River Wensum SAC
MIN 65 Stanninghall	1.43 km	Broadland SPA / Ramsar
		The Broads SAC

Distance between proposed mineral extraction sites and areas and the designated sites

Site	Distance to designated site	Designated site affected
MIN 202 Attlebridge	1.14 km	River Wensum SAC
-	4.93 km	Norfolk Valley Fens SAC
King's Lynn and West Norfolk si	tes	
MIN 6 Middleton	More than 5km from all	-
	designated sites	
MIN 40 East Winch	3.79 km	Norfolk Valley Fens SAC
SIL01 Bawsey	2.74km	Roydon Common Ramsar,
,		Roydon Common and
		Dersingham Bog SAC
MIN 76 Tottenhill	More than 5km from all	-
	designated sites	
MIN 206 Tottenhill	More than 5km from all	_
	designated sites	
MIN 204 Feltwell	Adjacent - 0 km	Breckland SPA
	2.03 km	Breckland SAC
AOS E Wormegay, Shouldham,	More than 5km from all	-
Marham, Shouldham Thorpe	designated sites	
AOS F Runcton Holme, Stow	More than 5km from all	-
Bardolph	designated sites	
AOS I Runcton Holme,	More than 5km from all	-
Shouldham Thorpe, Tottenhill	designated sites	
AOS J Tottenhill, Wormegay	More than 5km from all	-
	designated sites	
SIL 02 Shouldham, Marham	4.74 km	Breckland SPA
· · · · · · , · · ·	4.28 km	Norfolk Valley Fens SAC
North Norfolk sites	4.28 KIII	NOTION Valley Fells SAC
MIN 69 Aylmerton	0.65 km	Norfolk Valley Fens SAC
MIN 09 Ayimerton MIN 71 Holt	0.62 km	Norfolk Valley Fens SAC
MIN 115 North Walsham	More than 5km from all	NOTIOR Valley Fells SAC
		-
MIN 207 Edgofield	designated sites 2.57 km	Norfolk Valley Fond SAC
MIN 207 Edgefield		Norfolk Valley Fens SAC
MIN 208 East Beckham	1.45 km	Norfolk Valley Fens SAC
South Norfolk sites	More than 5km from all	
MIN 79 Swainsthorpe,		-
Swardeston, Stoke Holy Cross MIN 80 Swardeston	designated sites More than 5km from all	
WIIN 80 Swardeston		-
MIN 200 Forsham	designated sites	
MIN 209 Earsham	More than 5km from all	-
MIN 210 Forsham	designated sites More than 5km from all	
MIN 210 Earsham		-
NUN 211 Forsham	designated sites	
MIN 211 Earsham	More than 5km from all	-
MIN 212 Mundham	designated sites	The Presde SAC
MIN 212 Mundham	3.67 km	The Broads SAC
	2.04 lune / norman)	Broadland SPA/Ramsar
MIN 25 Haddiscoe	3.84 km (approx.)	The Broads SAC
		Broadland SPA/Ramsar
	4.36 km (approx.)	Breydon Water SPA / Ramsar

Task 1 Test of Likely Significant Effects Screening Matrix for sites concluded to be suitable for future mineral extraction

Key:

No LSE – No Likely Significant Effect

LSE – Likely Significant Effect on the site's conservation objectives requiring modification of development proposal, rejection of site or undertake Task 2 Appropriate Assessment

Uncertain – cannot determine if NLSE or LSE (see above) so may require modification of development proposal, rejection or policy or undertake a Task 2 Appropriate Assessment

Designated site	Qualifying feature	Impacts	Likely significant effect alone?	Likely significant effect in combination?
Breckland SPA	Stone-curlew	MIN 204 Feltwell	Uncertain –	Uncertain –
(2km IRZ)	Nightjar	The site is proposed for the extraction of sand and	dependent on only	dependent on only
	Woodlark	gravel and consists of three parcels of land. Two	the southern two	the southern two
		parcels of land are adjacent to the B1122 and the	of the three areas	of the three areas
		third parcel of land is immediately adjacent to the	proposed being	proposed being
		SPA. All three parcels of land are within the SPA's	extracted	extracted
		2km Impact Risk Zone for mineral development and		
		within the Protection Zone for stone curlews. The		
		potential exists for impacts from dust deposition,		
		noise and disturbance from mineral extraction to the		
		protected bird species.		
		There is an existing mineral extraction operation to		
		the north of this proposed site which is also close to		
		the Breckland SPA. As the two southern parcels of		
		land are located further from the SPA than the		
		existing mineral working to the north it is considered		
		that these parcels of land could be extracted without		
		giving rise to unacceptable impacts, if appropriate		
		mitigation is put in place in accordance with the		
		proposed specific site policy, at the planning		
		application stage.		

Designated site	Qualifying feature	Impacts	Likely significant effect alone?	Likely significant effect in combination?
		However, the most north-easterly parcel of land, which is adjacent to the SPA is closer than the current mineral working in this area. Therefore, it is uncertain whether adverse impacts can be adequately mitigated due to the proximity to the SPA.		
		SIL 02 Shouldham, Marham This area is proposed for the extraction of silica sand and is located 4.74 km from the SPA. Due to this distance, outside the Impact Risk Zone for mineral development, no likely significant effects are anticipated.	NLSE	NLSE due to the distance of the site from the SPA.
Breydon Water SPA (5km IRZ)	Bewick's swan Pied avocet European golden plover Northern lapwing Ruff Common tern Waterbird assemblage	 MIN 25 Haddiscoe This site is proposed for the extraction of sand and gravel and is located 4.36 km from Halvergate Marshes SSSI which forms part of the SPA. This is within the 5km Impact Risk Zone for mineral development. The site is located in a different hydrological catchment to the SSSI and therefore would not adversely affect the hydrology of the SSSI. Due to the distance of the site from the SPA on-site lighting would not disturb the birds on the SPA. Due to the distance of the site from the SPA. Due to the distance of the site from the SPA. Due to the distance of the site from the SPA. Due to the distance of the site from the SPA. Therefore no likely significant effects are anticipated. 	NLSE	NLSE due to the distance of the site from the SPA.
Broadland SPA (3km IRZ)	Great bittern Bewick's Swan Whooper swan Eurasian wigeon	MIN 37 Frettenham & Buxton with Lammas The site is proposed for the extraction of sand and gravel and is located 4.23 km from the SPA. Due to this distance, outside the Impact Risk Zone for mineral	NLSE	NLSE due to the distance of the site from the SPA.

Designated site	Qualifying feature	Impacts	Likely significant effect alone?	Likely significant effect in combination?
	Gadwall	development, no likely significant effects are		
	Northern shoveler	anticipated.		
	Eurasian marsh harrier	MIN 96 Spixworth, Horsham St Faith & Newton St	NLSE	NLSE due to the
	Hen harrier	Faith		distance of the site
	Ruff	The site is proposed for the extraction of sand and		from the SPA.
		gravel and is located 2.22 km from Crostwick Marsh		
		SSSI, which forms part of the SPA. It is within the		
		SPA's 3km Impact Risk Zone for mineral development.		
		The site is proposed as an extension to the existing		
		mineral working. The site is located up-gradient of		
		the SSSI and therefore would not adversely affect the		
		hydrology of the SSSI. Due to the distance of the site		
		from the SSSI on-site lighting would not disturb the		
		birds on the SPA. Extraction is expected to take place		
		at the same rate as the existing mineral working so		
		that there would not be an increase in traffic		
		movements. Due to the distance of the site from the		
		SPA, noise limits, operational hours and vehicle		
		movements could be suitably controlled through		
		planning conditions to ensure noise would not disturb		
		the birds on the SPA. Therefore no likely significant		
		effects are anticipated.		
		MIN 64 Horstead with Stanninghall	NLSE	NLSE due to the
		This site is proposed for the extraction of sand and		distance of the site
		gravel and is located 3.39 km from Crostwick Marsh		from the SPA.
		SSSI, which forms part of the SPA. Due to this		
		distance, outside the SPA's 3km Impact Risk Zone for		
		mineral development, no likely significant effects are		
		anticipated.		

Designated site	Qualifying feature	Impacts	Likely significant effect alone?	Likely significant effect in combination?
		MIN 65 Horstead with Stanninghall	NLSE	NLSE due to the
		This site is proposed for the extraction of sand and		distance of the site
		gravel and is located 1.43 km from Crostwick Marsh		from the SPA.
		SSSI, which forms part of the SPA. This is within the		
		SPA's 3km Impact Risk Zone for mineral development.		
		The site is proposed as an extension to the existing		
		mineral working. The site is located in a different		
		hydrological catchment to the SSSI and therefore		
		would not adversely affect the hydrology of the SSSI.		
		Extraction is expected to take place at the same rate		
		as the existing mineral working so that there would		
		not be an increase in traffic movements. Due to the		
		distance of the site from the SPA, noise limits,		
		operational hours and vehicle movements could be		
		suitably controlled through planning conditions to		
		ensure noise would not disturb the birds on the SPA.		
		Therefore no likely significant effects are anticipated.		
		MIN 25 Haddiscoe	NLSE	NLSE due to the
		This site is proposed for the extraction of sand and		distance of the site
		gravel and is located 3.84 km from the SPA. Due to		from the SPA.
		this distance, outside the SPA's 3km Impact Risk Zone		
		for mineral development, no likely significant effects		
		are anticipated.		
		MIN 212 Mundham	NLSE	NLSE due to the
		This site is proposed for the extraction of sand and		distance of the site
		gravel and is located 3.67 km from the SPA. Due to		from the SPA.
		this distance, outside the SPA's 3km Impact Risk Zone		
		for mineral development, no likely significant effects		
		are anticipated.		

Designated site	Qualifying feature	Impacts	Likely significant effect alone?	Likely significant effect in combination?
North Norfolk Coast SPA (5km IRZ)	Great bittern Pink-footed goose Dark-bellied brent goose Eurasian wigeon Eurasian marsh harrier Montagu's harrier Pied avocet Red knot Little tern Sandwich tern Common tern	There are no specific sites or areas of search within the Impact Risk Zone for mineral development (which extends 5km from the designated site). Therefore NLSE are expected.	NLSE	NLSE
Great Yarmouth North Denes SPA (3km IRZ)	Little tern	There are no specific sites or areas of search within the Impact Risk Zone (which extends 3km from the designated site). Therefore NLSE are expected.	NLSE	NLSE
Ouse Washes SPA (5km IRZ)	Bewick's swan Whooper swan Eurasian Wigeon Gadwall Eurasian Teal Mallard Northern pintail Gardaney Northern shoveler Hen harrier Ruff Black-tailed godwit Waterbird assemblage Breeding bird assemblage	There are no specific sites or areas of search within the Impact Risk Zone for mineral development (which extends 5km from the designated site). Therefore NLSE are expected.	NLSE	NLSE
The Wash SPA (5km IRZ)	Bewick's swan Pink-footed goose	There are no specific sites or areas of search within the Impact Risk Zone for mineral development (which	NLSE	NLSE

Designated site	Qualifying feature	Impacts	Likely significant effect alone?	Likely significant effect in combination?
	Dark-bellied brent goose Common shelduck Eurasian wigeon Gadwall Northern pintail Black (common) scoter Common goldeneye Eurasian oystercatcher Grey plover Red knot Sanderling Dunlin Black-tailed godwit Bar-tailed godwit Eurasian curlew Common redshank Ruddy turnstone Common tern Little tern Waterbird assemblage	extends 5km from the designated site). Therefore NLSE are expected.		
Breckland SAC (2km IRZ)	Inland dunes with open <i>Corynephorus</i> and <i>Agrostis</i> grasslands; Open grassland with grey-hair grass and common bent grass of inland dunes Natural eutrophic lakes with <i>Magnopotamion</i> or <i>Hydrocharition</i> -type vegetation; Naturally nutrient-	MIN 204 Feltwell This site is proposed for the extraction of sand and gravel and is located just over 2km from the Breckland SAC. Due to this distance, outside the SAC's 2km Impact Risk Zone for mineral development, no likely significant effects are anticipated.	NLSE	NLSE

Designated site	Qualifying feature	Impacts	Likely significant effect alone?	Likely significant effect in combination?
	rich lakes or lochs which are often dominated by pondweed European dry heaths Semi-natural dry grasslands and scrubland facies: on calcareous substrates (<i>Festuco- Brometalia</i>); Dry grasslands and scrublands on chalk or limestone Alluvial forests with <i>Alnus</i> <i>glutinosa</i> and <i>Fraxinus</i> <i>excelsior</i> (<i>Alno-Padion, Alnion</i> <i>incanae, Salicion albae</i>); Alder woodland on floodplains Great crested newt			
North Norfolk Coast SAC (5km IRZ)	Coastal lagoons Perennial vegetation of stony banks; Coastal Shingle vegetation outside the reach of waves Mediterranean and thermo- Atlantic halophilous scrubs (<i>Sarcocornetea fruticosi</i>); Mediterranean saltmarsh scrub Embryonic shifting dunes Shifting dunes along the shoreline with <i>Ammophila</i> <i>arenaria</i> ('white dunes'); Shifting dunes with marram	There are no specific sites or areas of search within the Impact Risk Zone for mineral development (which extends 5km from the designated site). Therefore NLSE are expected.	NLSE	NLSE

Designated site	Qualifying feature	Impacts	Likely significant effect alone?	Likely significant effect in combination?
	Fixed dunes with herbaceous vegetation ('grey dunes'); dune grassland			
	Humid dune slacks Otter Petalwort			
Norfolk Valley Fens SAC (3km IRZ)	Alkaline fens; Calcium-rich spring-fed fens Northern Atlantic wet heaths with <i>Erica tetralix;</i> wet heathland with cross-leaved heath European dry heaths	MIN 40 East Winch This site is proposed for the extraction of silica sand and is located 3.79 km from East Walton and Adcock's Common SSSI, which forms part of Norfolk Valley Fens SAC. Due to this distance, outside the SAC's 3km Impact Risk Zone for mineral development, no likely significant effects are anticipated.	NLSE	NLSE due to the distance of the site from the SAC
	Semi-natural dry grasslands and scrubland facies: on calcareous substrates (<i>Festuco- Brometalia</i>); Dry grasslands and scrublands on chalk and limestone <i>Molinia</i> meadows on calcareous, peaty or clayey-silt laden soils (<i>Molinion</i> <i>caeruleae</i>); Purple moor-grass meadows Calcareous fens with <i>Cladium</i> <i>mariscus</i> and species of the <i>Caricion davallianae; calcium</i> <i>rich fens dominated by great</i> <i>fen sedge (saw sedge)</i>	MIN 69 Aylmerton This site is proposed for the extraction of sand and gravel and is located 0.65 km from Sheringham and Beeston Regis Commons SSSI which forms part of Norfolk Valley Fens SAC. This is within the SAC's 3km Impact Risk Zone for mineral development. However, the site would be worked dry (above the water table) and therefore the hydrology of the SAC would not be affected. The site is also in a different hydrological catchment to the SAC. A dry working would also result in little or no run-off. Due to the distance from the SAC dust emissions could be satisfactorily controlled by planning conditions to ensure that the SAC is not adversely affected by dust deposition. Therefore no likely significant effects are anticipated.	NLSE	NLSE

Designated site	Qualifying feature	Impacts	Likely significant effect alone?	Likely significant effect in combination?
	Alluvial forests with Alnus	MIN 71 Holt	NLSE as long as the	NLSE as long as the
	glutinosa and Fraxinus	This site is proposed for the extraction of sand and	measures detailed	measures detailed
	excelsior (Alno-Padion, Alnion	gravel and is located 0.62 km from Holt Lowes SSSI	in this table and	in this table are
	incanae, Salicion albae); Alder	which forms part of Norfolk Valley Fens SAC. This is	implemented	implemented
	woodland on floodplains	within the SAC's 3km Impact Risk Zone for mineral	through the site	through the site
	Narrow-mouthed whorl snail	development. The SAC is water dependent and	policy and at the	policy and at the
	Desmoulin's whorl snail	adverse impacts might result from:	planning	planning
		Changes in drainage patterns and water table levels	application stage.	application stage.
		with potential impacts to the water dependent SAC.		
		Accumulation of dust with potential detrimental		
		effects on vegetation.		
		However, a Task 2 AA was carried out on this site in		
		2011 which concluded that:		
		Due to the distance of the site from the SAC dust		
		generation from site operations can be suitably		
		controlled through conditions to prevent any		
		deposition onto the SSSI/SAC.		
		If the mineral extraction is worked dry (with no		
		dewatering) by only extracting the top layer of sand		
		and gravel (1.1 million tonnes), which boreholes have		
		found to be dry, then there would be no adverse		
		effect on the integrity of the SAC. Therefore the		
		depth of the working will be restricted in the site		
		policy. In addition the site policy will state that there		
		should be no discharges to groundwater and site		
		drainage should be via a settlement lagoon to avoid		
		adverse effects from site runoff. At the planning		
		application stage the developer must demonstrate		
		that water use and drainage regime will not impact on		
		the SAC and provided details of adequate mitigation		

Designated site	Qualifying feature	Impacts	Likely significant effect alone?	Likely significant effect in combination?
		to manage dust. If these measures are undertaken		
		then no adverse effects are expected on the integrity of the SAC.		
		MIN 200 Carbrooke	NLSE	NLSE due to the
		This site is proposed for the extraction of sand and		distance of the site
		gravel and is located 4.47 km from 'Thompson Water,		from the SAC
		Carr and Common SSSI' which forms part of Norfolk		
		Valley Fens SAC. Due to this distance, outside the		
		SAC's 3km Impact Risk Zone for mineral development,		
		no likely significant effects are anticipated.		
		MIN 35 Quidenham	NLSE	NLSE
		This site is proposed for the extraction of sand and		
		gravel and is located 2.64 km from Swangey Fen SSSI		
		which forms part of Norfolk Valley Fens SAC. This is		
		within the SAC's 3km Impact Risk Zone for mineral		
		development. However, the site would be worked dry		
		(above the water table) and therefore the hydrology		
		of the SSSI would not be affected. A dry working		
		would also result in little or no run-off. Due to the		
		distance from the SAC dust emissions could be		
		satisfactorily controlled by planning conditions to		
		ensure that the SAC is not adversely affected by dust		
		deposition. Therefore no likely significant effects are		
		anticipated.		
		MIN 202 Attlebridge	NLSE	NLSE due to the
		This site is proposed for the extraction of sand and		distance of the site
		gravel and is located 4.93 km from Buxton Heath SSSI		from the SAC
		which forms part of Norfolk Valley Fens SAC. Due to		
		this distance, outside the SAC's 3km Impact Risk Zone		

Designated site	Qualifying feature	Impacts	Likely significant effect alone?	Likely significant effect in combination?
		for mineral development, no likely significant effects are anticipated.		
		SIL 02 Shouldham, Marham This area is proposed for the extraction of silica sand and is located 4.28 km from East Walton and Adcock's Common SSSI which forms part of Norfolk Valley Fens SAC. Due to the distance, outside the SAC's 3km Impact Risk Zone for mineral development, no significant impacts are expected.	NLSE	NLSE due to the distance of the site from the SAC
		MIN 207 Edgefield This site is proposed for the extraction of sand and gravel and is located 2.57 km from Holt Lowes SSSI which forms part of Norfolk Valley Fens SAC. This is within the SAC's 3km Impact Risk Zone for mineral development. However, the site would be worked dry (above the water table) and therefore the hydrology of the SAC would not be affected. A dry working would also result in little or no run-off. Due to the distance from the SAC dust emissions could be satisfactorily controlled by planning conditions to ensure that the SAC is not adversely affected by dust deposition. Therefore no likely significant effects are anticipated.	NLSE	NLSE

Designated site	Qualifying feature	Impacts	Likely significant effect alone?	Likely significant effect in combination?
		MIN 208 East Beckham This site is proposed for the extraction of sand and gravel and is located 1.45 km from Sheringham and Beeston Regis Commons SSSI which forms part of Norfolk Valley Fens SAC. This is within the SAC's 3km Impact Risk Zone for mineral development. However, the site would be worked dry (above the water table) and therefore the hydrology of the SAC would not be affected. The site is also in a different hydrological catchment to the SSSI. A dry working would also result in little or no run-off. Due to the distance from the SAC dust emissions could be satisfactorily controlled by planning conditions to ensure that the SAC is not adversely affected by dust deposition. Therefore no likely significant effects are anticipated.	NLSE	NLSE
Overstrand Cliffs SAC (200m IRZ)	Vegetated sea cliffs of the Atlantic and Baltic coasts	There are no specific sites or areas of search within the Impact Risk Zone for mineral development (which extends 200 metres from the designated site). Therefore NLSE are expected.	NLSE	NLSE
Paston Great Barn SAC	Barbastelle bats	There are no specific sites or areas of search within the Impact Risk Zone for all development (which extends 50 metres from the designated site). Therefore NLSE are expected.	NLSE	NLSE
River Wensum SAC (3km IRZ)	Water courses of plain to montane levels with the <i>Ranunculion fluitantis</i> and <i>Callitricho-Batrachion</i> vegetation; Rivers with floating vegetation often dominated by	MIN 12 Beetley This site is proposed for sand and gravel extraction and is located 3.47 km from the River Wensum SAC. Due to this distance, outside the SAC's 3km Impact Risk Zone for mineral development, no likely significant effects are anticipated.	NLSE	NLSE
	water-crowfoot	MIN 51 Beetley	NLSE	NLSE

Designated site	Qualifying feature	Impacts	Likely significant effect alone?	Likely significant effect in combination?
	Desmoulin's whorl snail	This site is proposed for sand and gravel extraction		
	White-clawed (or Atlantic	and is located 4.59 km from the River Wensum SAC.		
	stream) crayfish	Due to this distance, outside the SAC's 3km Impact		
	Brook lamprey	Risk Zone for mineral development, no likely		
	Bullhead	significant effects are anticipated.		
		MIN 13 Beetley	NLSE	NLSE
		This site is proposed for sand and gravel extraction		
		and is located 4.54 km from the River Wensum SAC.		
		Due to this distance, outside the SAC's 3km Impact		
		Risk Zone for mineral development, no likely		
		significant effects are anticipated.		
		MIN 202 Attlebridge	NLSE	NLSE
		This site is proposed for sand and gravel extraction		
		and is located 1.14 km from the River Wensum SAC.		
		This is within the SAC's 3km Impact Risk Zone for		
		mineral development. However, the site would be		
		worked dry (above the water table) and therefore the		
		hydrology of the SAC would not be affected. A dry		
		working would also result in little or no run-off. Due		
		to the distance from the SAC dust emissions could be		
		satisfactorily controlled by planning conditions to		
		ensure that the SAC is not adversely affected by dust		
		deposition. Therefore no likely significant effects are		
		anticipated.		
		MIN 96 Spixworth, Horsham St Faith & Newton St	NLSE	NLSE
		Faith		
		This site is proposed for sand and gravel extraction		
		and is located 4.76 km from the River Wensum SAC.		
		Due to this distance, outside the SAC's 3km Impact		

Designated site	Qualifying feature	Impacts	Likely significant effect alone?	Likely significant effect in combination?
		Risk Zone for mineral development, no likely		
		significant effects are anticipated.		
The Broads SAC (3km IRZ)	Hard oligo-mesotrophic waters with benthic vegetation of <i>Chara</i> spp.; Calcium-rich nutrient-poor lakes, lochs and pools Natural eutrophic lakes with <i>Magnopotamion</i> or	MIN 64 Horstead with Stanninghall This site is proposed for the extraction of sand and gravel and is located 3.39 km from Crostwick Marsh SSSI, which forms part of the SAC. Due to this distance, outside the SAC's 3km Impact Risk Zone for mineral development, no likely significant effects are anticipated.	NLSE	NLSE due to the distance of the site from the SAC.
	Hydrocharition-type vegetation; Naturally nutrient- rich lakes or lochs which are often dominated by pondweed <i>Molinia</i> meadows on calcareous, peaty or clayey- silt-laden soils (<i>Molinion</i> <i>caeruleae</i>); Purple moor-grass meadows Transition mires and quaking bogs; Very wet mires often identified by an unstable `quaking` surface Calcareous fens with <i>Cladium</i> <i>mariscus</i> and species of the <i>Caricion davallianae</i> ; Calcium- rich fen dominated by great	MIN 96 Spixworth, Horsham St Faith & Newton St Faith This site is proposed for sand and gravel extraction and is located 2.22 km from Crostwick Marsh SSSI, which forms part of The Broads SAC. This is within the SAC's 3km Impact Risk Zone for mineral development. The site is proposed as an extension to the existing mineral working. The site is located up-gradient of the SSSI and therefore would not adversely affect the hydrology of the SSSI. Extraction is expected to take place at the same rate as the existing mineral working so that there would not be an increase in traffic movements. Due to the distance from the SAC dust emissions could be satisfactorily controlled by planning conditions to ensure that the SAC is not adversely affected by dust deposition. Therefore no likely significant effects are anticipated.	NLSE	NLSE due to distance of the site from the SAC
	fen sedge (saw sedge) Alkaline fens; Calcium-rich springwater-fed fens	MIN 37 Frettenham & Buxton with Lammas This site is proposed for the extraction of sand and gravel and is located 4.23 km from the SAC. Due to this distance, outside the SAC's 3km Impact Risk Zone	NLSE	NLSE due to the distance of the site from the SAC.

Designated site	Qualifying feature	Impacts	Likely significant effect alone?	Likely significant effect in combination?
	Alluvial forests with Alnus	for mineral development, no likely significant effects		
	glutinosa and Fraxinus	are anticipated.		
	excelsior (Alno-Padion, Alnion	MIN 65 Horstead with Stanninghall	NLSE	NLSE due to
	incanae, Salicion albae); Alder	The site is proposed for the extraction of sand and		distance of the site
	woodland on floodplains	gravel and is located 1.43 km from Crostwick Marsh		from the SAC.
	Desmoulin's whorl snail	SSSI, which forms part of the SAC. This is within the		
	Otter	SAC's 3km Impact Risk Zone for mineral development.		
	Fen orchid	The site is proposed as an extension to the existing		
	Little whorlpool ram's-horn	mineral working. The site is located in a different		
	snail	hydrological catchment to the SSSI and therefore		
		would not adversely affect the hydrology of the SSSI.		
		Extraction is expected to take place at the same rate		
		as the existing mineral working so that there would		
		not be an increase in traffic movements. Due to the		
		distance from the SAC dust emissions could be		
		satisfactorily controlled by planning conditions to		
		ensure that the SAC is not affected by dust deposition.		
		Therefore no likely significant effects are anticipated.		
		MIN 25 Haddiscoe	NLSE	NLSE due to the
		This site is proposed for the extraction of sand and		distance of the site
		gravel and is located 3.84 km from the SAC. Due to		from the SAC.
		this distance, outside the SAC's 3km Impact Risk Zone		
		for mineral development, no likely significant effects are anticipated.		

Designated site	Qualifying feature	Impacts	Likely significant effect alone?	Likely significant effect in combination?
		MIN 212 Mundham This site is proposed for the extraction of sand and gravel and is located 3.67 km from the SAC. Due to this distance, outside the SAC's 3km Impact Risk Zone for mineral development, no likely significant effects are anticipated.	NLSE	NLSE due to the distance of the site from the SAC.
Ouse Washes SAC (5km IRZ)	Spined loach	There are no specific sites or areas of search within the Impact Risk Zone for mineral development (which extends 5km from the designated site). Therefore NLSE are expected.	NLSE	NLSE
Roydon Common and Dersingham Bog SAC (5km IRZ)	Depressions on peat substrates of the <i>Rhynchosporion</i> Northern Atlantic wet heaths with <i>Erica tetralix;</i> Wet heathland with cross-leaved heath European dry heaths	SIL 01 Bawsey This site is proposed for the extraction of 1.2 million tonnes of silica sand. The site is 2.74 km from Roydon Common SSSI, which forms part of the Roydon Common and Dersingham Bog SAC. The site is within the Impact Risk Zone of Roydon Common SSSI to mineral development (which extends 3km from the designated site). A small part of this site is within the hydrological catchment for Roydon Common SSSI. However, the flow gradient to Roydon Common is from the north and site SIL01 is located to the south. In addition Bawsey Lakes are located between SIL 01 and Roydon Common. Therefore no likely significant effects are expected.	NLSE	NLSE Site MIN 40 at East Winch is located just over 5km from Roydon Common and outside both the Impact Risk Zone and hydrological catchment for Roydon Common.
The Wash and North Norfolk Coast SAC (5km IRZ)	Sandbanks which are slightly covered by sea water all the time; subtidal sandbanks Mudflats and sandflats not covered by seawater at low	There are no specific sites or areas of search within the Impact Risk Zone (which extends 5km from the designated site). Therefore NLSE are expected.	NLSE	NLSE

Designated site	Qualifying feature	Impacts	Likely significant effect alone?	Likely significant effect in combination?
	tide; intertidal mudflats and sandflats Large shallow inlets and bays Reefs <i>Salicornia</i> and other annuals colonising mud and sand; Glasswort and other annuals colonising mud and sand Atlantic salt meadows (<i>Glauco- Puccinellietalia maritimae</i>) Mediterranean and thermo- Atlantic halophilous scrubs (<i>Sarcocornetea fruticosi</i>); Mediterranean saltmarsh scrub Coastal lagoons Common seal Otter			
Waveney and Little Ouse Valley Fens SAC (3km IRZ)	Molinia meadows on calcareous, peaty or clayey- silt-laden soils (Molinion caeruleae); Purple moor-grass meadows Calcareous fens with Cladium mariscus and species of the Caricion davallianae; Calcium- rich fen dominated by great fen sedge (saw sedge) Desmoulin`s whorl snail	There are no specific sites or areas of search within the Impact Risk Zone for mineral development (which extends 3km from the designated site). Therefore NLSE are expected.	NLSE	NLSE

Designated site	Qualifying feature	Impacts	Likely significant effect alone?	Likely significant effect in combination?
Winterton – Horsey Dunes SAC (3km IRZ)	Embryonic shifting dunes Shifting dunes along the shoreline with <i>Ammophila</i> <i>arenaria</i> ("white dunes"); Shifting dunes with marram Atlantic decalcified fixed dunes (<i>Calluno-Ulicetea</i>)* Humid dune slacks	There are no specific sites or areas of search within the Impact Risk Zone for mineral development (which extends 3km from the designated site). Therefore NLSE are expected.	NLSE	NLSE
Haisborough, Hammond and Winterton SAC	Sandbanks which are slightly covered by seawater all the time Sabellaria spinulosa reef.	Due to the location of the SAC off the coast, and the vulnerabilities of the SAC (there is no Impact Risk Zone, for on shore mineral development), no likely significant effect is expected from the proposed mineral site allocations.	NLSE	NLSE
Outer Thames Estuary SPA	Red-throated diver Additional qualifying features: Common tern Little tern	Due to the location of the SPA off the coast, and the vulnerabilities of the SPA, no likely significant effect is expected from the proposed mineral site allocations.	NLSE	NLSE
Breydon Water Ramsar (5km IRZ)	Criterion 5 Waterfowl assemblage Criterion 6 Bewick's swan Lapwing	MIN 25 Haddiscoe This site is proposed for the extraction of sand and gravel and is located 4.36 km from Halvergate Marshes SSSI which forms part of the Ramsar site. This is within the 5km Impact Risk Zone for mineral development. The site is located in a different hydrological catchment to the SSSI and therefore would not adversely affect the hydrology of the SSSI. Due to the distance of the site from the Ramsar, on- site lighting would not disturb the birds on the Ramsar site. Due to the distance of the site from the Ramsar, noise limits, operational hours and vehicle movements could be suitably controlled through	NLSE	NLSE due to the distance of the site from the Ramsar

Designated site	Qualifying feature	Impacts	Likely significant effect alone?	Likely significant effect in combination?
		planning conditions to ensure noise would not disturb		
		the birds on the Ramsar site. Therefore no likely		
		significant effects are anticipated.		
Broadland	Criterion 2	MIN 37 Frettenham & Buxton with Lammas	NLSE	NLSE due to the
Ramsar	Calcareous fens with Cladium	This site is proposed for the extraction of sand and		distance of the site
(3km IRZ)	mariscus and Caricion	gravel and is located 4.23 km from the Ramsar. Due to		from the Ramsar.
	davallianae	this distance, outside the Impact Risk Zone for mineral		
	Calcium-rich fen dominated by	development, no likely significant effects are		
	great fen sedge	anticipated.		
	Alkaline fens Alluvial forests Desmolin's whorl snail Otter Fen Orchid	MIN 96 Spixworth, Horsham St Faith & Newton St Faith This site is proposed for the extraction of sand and gravel and is located 2.22 km from Crostwick Marsh SSSI, which forms part of the Ramsar. It is within the 3km Impact Risk Zone for mineral development. The site is proposed as an extension to the existing mineral working. The site is located up gradient of	NLSE	NLSE
		mineral working. The site is located up-gradient of the SSSI and therefore would not adversely affect the hydrology of the SSSI. Extraction is expected to take		
		place at the same rate as the existing mineral working so that there would not be an increase in traffic movements. Due to the distance from the Ramsar		
		dust emissions could be satisfactorily controlled by planning conditions to ensure that the Ramsar is not		
		affected by dust deposition. Due to the distance of		
		the site from the SSSI on-site lighting would not		
		disturb the birds on the Ramsar site. Due to the		
		distance of the site from the Ramsar, noise limits,		
		operational hours and vehicle movements could be		
		suitably controlled through planning conditions to		

Designated site	Qualifying feature	Impacts	Likely significant effect alone?	Likely significant effect in combination?
		ensure noise would not disturb the birds on the		
		Ramsar site. Therefore no likely significant effects are anticipated		
		MIN 64 Horstead with Stanninghall	NLSE	NLSE due to the
		This site is proposed for the extraction of sand and		distance of the site
		gravel and is located 3.39 km from Crostwick Marsh		from the Ramsar.
		SSSI, which forms part of the Ramsar. Due to this		
		distance, outside the Impact Risk Zone for mineral		
		development, no likely significant effects are		
		anticipated.		
	Criterion 6	MIN 65 Horstead with Stanninghall	NLSE	NLSE due to the
	Bewick's Swan	This site is proposed for the extraction of sand and		distance of the site
	Wigeon	gravel and is located 1.43 km from Crostwick Marsh		from the Ramsar
	Gadwall	which forms part of the Ramsar. It is within the 3km		
	Shoveler	Impact Risk Zone for mineral development. The site is		
		proposed as an extension to the existing mineral		
		working.		
		The site is located in a different hydrological		
		catchment to the SSSI and therefore would not		
		adversely affect the hydrology of the SSSI. Extraction		
		is expected to take place at the same rate as the		
		existing mineral working so that there would not be		
		an increase in traffic movements. Due to the distance		
		from the Ramsar dust emissions could be satisfactorily		
		controlled by planning conditions to ensure that the		
		Ramsar is not affected by dust deposition.		
		Due to the distance of the site from the Ramsar, on-		
		site lighting would not disturb the birds on the		
		Ramsar. Due to the distance of the site from the		
		Ramsar, noise limits, operational hours and vehicle		

Designated site	Qualifying feature	Impacts	Likely significant effect alone?	Likely significant effect in combination?
		movements could be suitably controlled through planning conditions to ensure noise would not disturb the birds on the Ramsar. Therefore no likely significant effects are anticipated.		
		MIN 25 Haddiscoe This site is proposed for the extraction of sand and gravel and is located 3.84 km from the Ramsar. Due to this distance, outside the Impact Risk Zone for mineral development, no likely significant effects are anticipated.	NLSE	NLSE due to the distance of the site from the Ramsar.
		MIN 212 Mundham This site is proposed for the extraction of sand and gravel and is located 3.67 km from the Ramsar. Due to this distance, outside the Impact Risk Zone for mineral development, no likely significant effects are anticipated.	NLSE	NLSE due to the distance of the site from the Ramsar.
North Norfolk Coast Ramsar	Criterion 1 Long expanse of undeveloped coastal habitat. It is a good example of marshland coast, saltmarshes, shingle banks and sand dunes. Brackish water lagoons and freshwater grazing marsh and reed beds.	There are no specific sites or areas of search within the Impact Risk Zone for mineral development (which extends 5km from the designated site). Therefore NLSE are expected.	NLSE	NLSE

Designated site	Qualifying feature	Impacts	Likely significant effect alone?	Likely significant effect in combination?
	Criterion 2 Supports at least three Red Data Book and nine nationally scarce vascular plants, one Red Data Book lichens and 38 Red Data Book invertebrates. Criterion 5 Waterfowl assemblages of international importance			
	Criterion 6 Pink-footed goose Brent goose Wigeon Pintail Knot Little tern Sandwick tern Common tern			
Ouse Washes Ramsar	Criterion 1 One of the most extensive areas of seasonally-flooded washland of its type in Britain.	There are no specific sites or areas of search within the Impact Risk Zone for mineral development (which extends 5km from the designated site). Therefore NLSE are expected.	NLSE	NLSE
	Criterion 2 The site supports several nationally scarce plants and relict fenland fauna, including the British Red Data Book species 'The Scarce Chaser' dragonfly <i>Libellula fulva</i> and			

Designated site	Qualifying feature	Impacts	Likely significant effect alone?	Likely significant effect in combination?
	the riffle beetle <i>Oulimnius</i> <i>major</i> . The site also supports a diverse assemblage of nationally rare breeding waterfowl			
	Criterion 5 Assemblage of waterfowl of international importance			
	Criterion 6 Bewick's Swan Whooper Swan Wigeon Pintail Teal Gadwell Shoveler			
Redgrave and South Lopham Fens Ramsar (3km IRZ)	Criterion 1 The site is an extensive example of spring-fed lowland base-rich valley, remarkable for its lack of fragmentation. Criterion 2 Supports many rare and scarce invertebrates including the fen raft spider Dolomedes plantarius	There are no specific sites or areas of search within the Impact Risk Zone for mineral development (which extends 3km from the designated site). Therefore NLSE are expected.	NLSE	NLSE

Designated site	Qualifying feature	Impacts	Likely significant effect alone?	Likely significant effect in combination?
	Criterion 3 Supports many rare and scarce invertebrates including the fen raft spider <i>Dolomedes</i> <i>plantarius,</i> important for maintaining the biological diversity of the region.			
Roydon Common Ramsar (5km IRZ)	Criterion 1 Extensive example of valley mire-heathland biotope within East Anglia – It is a mixed valley mire holding vegetation communities which reflect the influence of both base-poor and base-rich water. Criterion 3 The vegetation communities have a restricted distribution within Britain. – It also supports a number of acidophilic invertebrates outside their normal geographic range and six British Red data book invertebrates.	SIL01 Bawsey This site is proposed for the extraction of silica sand and is located 2.74 km from Roydon Common Ramsar. This is within the 5km Impact Risk Zone for mineral development. A small part of this site is within the hydrological catchment for Roydon Common SSSI. However, the flow gradient to Roydon Common is from the north and site SIL 01 is located to the south. In addition Bawsey Lakes are located between SIL 01 and Roydon Common. Therefore no likely significant effects are expected.	NLSE	NLSE
The Wash Ramsar	Criterion 1 The Wash comprises very	There are no specific sites or areas of search within the Impact Risk Zone for mineral development (which	NLSE	NLSE
(5km IRZ)	extensive saltmarshes, major intertidal banks of sand and	extends 5km from the designated site). Therefore NLSE are expected.		

Designated site	Qualifying feature	Impacts	Likely significant effect alone?	Likely significant effect in combination?
	mud, shallow water and deep			
	channels.			
	Criterion 3			
	The site is important for the			
	inter-relationships between its			
	various components including			
	saltmarshes, intertidal sand			
	and mudflats and the			
	estuarine waters. The			
	saltmarshes and the plankton			
	in the estuarine water provide			
	a primary source of organic			
	material which, together with			
	organic matter, forms the basis			
	for the high productivity of the			
	estuary	-		
	Criterion 5			
	Waterfowl assemblages of			
	international importance.			
	Criterion 6			
	Pink-footed goose			
	Brent goose			
	Wigeon Pintail			
	Knot			
	Oystercatcher			
	Grey plover			
	Sanderling			
	Dunlin			
	Curlew			
	Bar-tailed godwit			

Designated site	Qualifying feature	Impacts	Likely significant effect alone?	Likely significant effect in combination?
	Redshank			
	Turnstone			
Dersingham Bog Ramsar (5km IRZ)	Criterion 2 Supports an important assemblage of invertebrates - nine British Red Data Book species have been recorded.	There are no specific sites or areas of search within the Impact Risk Zone for mineral development (which extends 5km from the designated site). Therefore NLSE are expected.	NLSE	NLSE

3. Summary and Recommendations for Task 2

Summary of Task 1 Assessment results for proposed minerals and waste planning policies

Following the review of the proposed policies within the Initial Consultation document of the M&WLPR, there were no policies identified which could result in likely significant effects on a European designated site (see section 2.1).

Site	Parish	Estimated mineral	Mineral type	Task 1 asses	ssment	Designated sites affected
reference		resource (tonnes)		alone	in-combination	
MIN 12	Beetley	1,175,000	Sand & gravel	NLSE	NLSE	-
MIN 51	Beetley	70,000	Sand & gravel	NLSE	NLSE	-
MIN 13	Beetley	320,000	Sand & gravel	NLSE	NLSE	-
MIN 200	Carbrooke	300,000	Sand & gravel	NLSE	NLSE	-
MIN 35	Quidenham	500,000	Sand & gravel	NLSE	NLSE	-
MIN 202	Attlebridge	1,000,000 - 2,000,000	Sand & gravel	NLSE	NLSE	
MIN 37	Frettenham, Buxton with Lammas	1,450,000	Sand & gravel	NLSE	NLSE	-
MIN 64	Horstead with Stanninghall	650,000	Sand & gravel	NLSE	NLSE	
MIN 65	Stanninghall	4,500,000	Sand & gravel	NLSE	NLSE	
MIN 96	Spixworth, Horsham St Faith & Newton St Faith	1,600,000	Sand & gravel	NLSE	NLSE	
MIN 6	Middleton	1,416,000	Carstone	NLSE	NLSE	-
MIN 40	East Winch	3,000,000	Silica sand	NLSE	NLSE	-
SIL 01	Bawsey	1,200,000	Silica sand	NLSE	NLSE	-
MIN 204	Feltwell	580,000	Sand & gravel	uncertain	uncertain	Breckland SPA
MIN 76	Tottenhill	585,000	Sand & gravel	NLSE	NLSE	-
MIN 206	Tottenhill	245,000	Sand & gravel	NLSE	NLSE	-
MIN 69	Aylmerton	2,200,000	Sand & gravel	NLSE	NLSE	-
MIN 71	Holt	1,100,000	Sand & gravel	NLSE	NLSE	-
MIN 115	North Walsham	1,100,000	Sand & gravel	NLSE	NLSE	-

Summary of Task 1 Assessment results for sites with an initial conclusion of 'suitable for future mineral extraction'

Site	Parish	Estimated mineral	Mineral type	Task 1 assessment		Designated sites affected
reference		resource (tonnes)		alone	in-combination	
MIN 207	Edgefield	725,000	Sand & gravel	NLSE	NLSE	-
MIN 208	East Beckham	1,320,000	Sand & gravel	NLSE	NLSE	-
MIN 209	Earsham	435,000	Sand & gravel	NLSE	NLSE	-
MIN 210	Earsham	750,000	Sand & gravel	NLSE	NLSE	-
MIN 211	Earsham	485,000	Sand & gravel	NLSE	NLSE	-
MIN 25	Haddiscoe	1,300,000	Sand & gravel	NLSE	NLSE	-
MIN 212	Mundham	325,000	Sand & gravel	NLSE	NLSE	-
MIN 79	Swainsthorpe,	1,970,000	Sand & gravel	NLSE	NLSE	-
	Swardeston,					
	Stoke Holy Cross					
MIN 80	Swardeston	750,000	Sand & gravel	NLSE	NLSE	-

Areas of	Parish	Estimated	Mineral type	Task 1 assessment		Designated
Search reference		mineral resource (tonnes)		alone	in-combination	sites affected
AOS E	Wormegay, Shouldham, Marham, Shouldham Thorpe	Unknown	Silica sand	NLSE	NLSE	-
AOS F	Runcton Holme, Stow Bardolph	Unknown	Silica sand	NLSE	NLSE	-
AOS I	Runcton Holme, Shouldham Thorpe, Tottenhill	Unknown	Silica sand	NLSE	NLSE	-
AOS J	Tottenhill, Wormegay	Unknown	Silica sand	NLSE	NLSE	-
SIL 02	Shouldham, Marham	16,000,000	Silica sand	NLSE	NLSE	-

Plan Background					
Name of the plan	Norfolk Minerals and Waste Local Plan Review				
Name of the European	Breckland SAC				
designated site	Paston Great Barn SAC				
	Overstrand Cliffs SAC				
	North Norfolk Coast SAC				
	Haisborough, Hammond and Winterton SAC				
	Winterton – Horsey Dunes SAC				
	Waveney and Little Ouse Washes SAC				
	River Wensum SAC				
	Roydon Common and Dersingham Bog SAC				
	Ouse Washes SAC / Ouse Washes SPA				
	Norfolk Valley Fens SAC				
	The Broads SAC / The Broads SPA				
	The Wash and North Norfolk Coast SAC				
	Breydon Water SPA				
	The Wash SPA / The Wash Ramsar				
	Great Yarmouth North Denes SPA				
	North Norfolk Coast SPA				
	Outer Thames Estuary SPA				
	Breydon Water Ramsar				
	Broadland Ramsar				
	Dersingham Bog Ramsar				
	Roydon Common Ramsar				
	Redgrave and South Lopham Fens Ramsar				
	Ouse Washes Ramsar				
	North Norfolk Coast Ramsar				
Description of the plan	The Minerals and Waste Local Plan Review covers the period to the end of 2036. It includes a vision and strategic objectives for minerals and waste development over the plan period. It will include policies to be used in the determination of planning applications for minerals extraction and associated development and for waste management facilities. It will include criteria based policies for the location of waste management facilities. It will also allocate sites and areas for future mineral extraction during the plan period. Specific sites for future mineral extraction have been proposed by landowners and mineral extraction companies. The proposed specific sites and areas for mineral extraction have been assessed against environmental, transport, landscape, historic environment and amenity constrains. The result of this				
	assessment was an initial conclusion on the suitability of sites for				
Is the plan directly connected	future mineral extraction during the plan period. No				
with or necessary to the					
management of the site					
(provide details)?					
(provide details)!					

Habitats Directive Matrix with Findings of No Significant Effects

	The Assessment of Significance of Effects
Describe how the plan	Waste management facilities might result in significant impacts to
(alone or in	European designated sites in terms of noise, dust, air quality, lighting
combination) is likely	and water pollution.
to effect the European	Mineral extraction sites and associated facilities might result in
designated site	significant impacts to European designated sites due to noise, dust, air quality, lighting, habitat loss, habitat damage, impacts to water quality
	and water resources.
Explain why these	Minerals and Waste Planning Policies
effects are not considered significant	The majority of policies do not promote growth in any particular location and are criteria based policies. The relevant policies require compliance with Policy MW2. All planning applications will need to be determined in accordance with Policy MW2 which includes a requirement for it to be demonstrated that developments would not have an unacceptable impact (including cumulative impact) on the natural environment, including internationally designated sites. Any proposals in proximity to the Breckland SPA will also need to be determined in accordance with Policy MW5.
	Potential impacts from waste management facilities could be mitigated through the design and operation of sites and all planning applications for waste management facilities will need to be determined in accordance with the plan which includes compliance with Policy MW2. Any proposals in proximity to the Breckland SPA will also need to be determined in accordance with Policy MW5.
	Potential impacts from mineral extraction could be mitigated through the design and operation of sites and all planning applications for mineral extraction sites will be determined in accordance with the relevant policies of the plan, which includes Policy MW2. Proposed sites located in proximity to the Breckland SPA will also need to comply with Policy MW5.
	Specific sites and areas for mineral extraction The designated sites list in the table on the previous page are considered sufficiently distant from the proposed mineral extraction sites that likely impacts are not considered significant. In the specific case of MIN 71 and the Norfolk Valley Fens SAC, a Task 2 Appropriate Assessment concluded that, subject to only extracting mineral from above the water table and mitigation measures regarding dust emissions and run off,

Data collected to carry out the assessment					
Who carried out the assessment?	Sources of data	Level of assessment completed	Where can the assessment be accessed and viewed?		
Norfolk County Council	Natural England JNCC	Task 1	Norfolk County Council		

	Plan Background
Name of project or plan	Norfolk Minerals and Waste Local Plan Review
Name of the European designated site	Breckland SPA
Description of the project or plan	The Minerals and Waste Local Plan Review covers the period to the end of 2036. It includes a vision and strategic objectives for minerals and waste development over the plan period. It will include policies to be used in the determination of planning applications for minerals extraction and associated development and for waste management facilities. It will include criteria based policies for the location of waste management facilities. It will also allocate sites and areas for future mineral extraction during the plan period. Specific sites for future mineral extraction companies. The proposed specific sites and areas for mineral extraction have been assessed against environmental, transport, landscape, historic environment and amenity constrains. The result of this assessment was an initial conclusion on the suitability of sites for future mineral extraction during the plan period.
Is the project or plan directly connected with or necessary to the management of the site (provide details)?	No

Habitats Directive Matrix with Findings of Significant Effects

The Assessment of Significance of Effects				
Describe how the project or plan (alone or in-	Breckland SPA – uncertain effects alone and in-			
combination) is likely to affect the European	combination might result from mineral			
designated site.	extraction within the north-eastern parcel of			
	land in site MIN 204 at Feltwell due to dust			
	deposition, noise and disturbance from mineral			
	extraction to the protected bird species.			
Explain why these effects are considered	Likely impacts might affect the conservation			
significant	objectives of the designated sites and			
	jeopardize the achievement of favourable			
	conditions.			

Appendix A - Designated sites and qualifying features

As required by the European Directive, 'Conservation Objectives' have been established by Natural England, which should define the required ecologically robust state for each European site interest feature. All sites should be meeting their conservation objectives. When being fully met, each sites will be adequately contributing to the overall favourable conservation status of the species or habitat interest features across its natural range. Where conservation features are not being met at a site level, and the interest feature is therefore not contributing to overall favourable conservation status of the species or habitat, plans should be in place for adequate restoration.

In 2012, Natural England issued a set of generic European site Conservation Objectives, which should be applied to each interest feature of each European site. These generic objectives were the first stage in Natural England's project to renew conservation objectives, and the second stage, which is to provide more detailed and site specific information for each site to support the generic objectives is now underway. The site specific information is referred to as 'Supplementary Advice'.

The new list of generic Conservation Objectives for each European site includes an overarching objective, followed by a list of attributes that are essential for the achievement of the overarching objective. Whilst the generic objectives currently issued are standardised, they are to be applied to each interest feature of each European site, and the application and achievement of those objectives will therefore be site specific and dependant on the nature and characteristics of the site. The second stage, providing the Supplementary Advice will underpin these generic objectives with much more site-specific information.

For SPAs, the conservation objectives are:

With regard to the SPA and the individual species and/or assemblage of species for which the site has been classified (the 'Qualifying Features' listed above), and subject to natural change;

Ensure that the integrity of the site is maintained or restored as appropriate, and ensure that the site contributes to achieving the aims of the Wild Birds Directive, by maintaining or restoring;

- The extent and distribution of the habitats of the qualifying features
- The structure and function of the habitats of the qualifying features
- The supporting processes on which the habitats of the qualifying features rely
- The population of each of the qualifying features, and,
- The distribution of the qualifying features within the site.

For SACs, the conservation objectives are:

With regard to the SAC and the natural habitats and/or species for which the site has been designated (the 'Qualifying Features' listed below), and subject to natural change;

Ensure that the integrity of the site is maintained or restored as appropriate, and ensure that the site contributes to achieving the Favourable Conservation Status of its Qualifying Features, by maintaining or restoring;

- The extent and distribution of qualifying natural habitats and habitats of qualifying species
- The structure and function (including typical species) of qualifying natural habitats
- The structure and function of the habitats of qualifying species
- The supporting processes on which qualifying natural habitats and the habitats of qualifying species rely
- The populations of qualifying species, and,
- The distribution of qualifying species within the site.

Further detailed description of each interest feature in terms of its characteristics within the individual European site is provided on the JNCC website. The four figure reference numbers are the EU reference numbers given to each habitat and species listed within the Annexes of the European Directives.

Breckland SPA - Qualifying Features

A133 Burhinus oedicnemus; Stone-curlew (Breeding) A224 Caprimulgus europaeus; European nightjar (Breeding) A246 Lullula arborea; Woodlark (Breeding)

Breydon Water SPA - Qualifying Features

A037 Cygnus columbianus bewickii; Bewick's swan (Non-breeding) A132 Recurvirostra avosetta; Pied avocet (Non-breeding) A140 Pluvialis apricaria; European golden plover (Non-breeding) A142 Vanellus vanellus; Northern lapwing (Non-breeding) A151 Philomachus pugnax; Ruff (Non-breeding) A193 Sterna hirundo; Common tern (Breeding) Waterbird assemblage

Broadland SPA - Qualifying Features

A021 Botaurus stellaris; Great bittern (Breeding)
A037 Cygnus columbianus bewickii; Bewick's swan (Non-breeding)
A038 Cygnus cygnus; Whooper swan (Non-breeding)
A050 Anas penelope; Eurasian wigeon (Non-breeding)
A051 Anas strepera; Gadwall (Non-breeding)
A056 Anas clypeata; Northern shoveler (Non-breeding)
A081 Circus aeruginosus; Eurasian marsh harrier (Breeding)
A082 Circus cyaneus; Hen harrier (Non-breeding)
A151 Philomachus pugnax; Ruff (Non-breeding)

North Norfolk Coast SPA - Qualifying Features

A021 Botaurus stellaris; Great bittern (Breeding)
A040 Anser brachyrhynchus; Pink-footed goose (Non-breeding)
A046a Branta bernicla bernicla; Dark-bellied brent goose (Non-breeding)
A050 Anas penelope; Eurasian wigeon (Non-breeding)
A081 Circus aeruginosus; Eurasian marsh harrier (Breeding)
A084 Circus pygargus; Montagu's harrier (Breeding)
A132 Recurvirostra avosetta; Pied avocet (Breeding)
A143 Calidris canutus; Red knot (Non-breeding)
A191 Sterna sandvicensis; Sandwich tern (Breeding)
A193 Sterna hirundo; Common tern (Breeding)
A195 Sterna albifrons; Little tern (Breeding)

Great Yarmouth North Denes SPA - Qualifying Features

A195 Sterna albifrons; Little tern (Breeding)

Ouse Washes SPA - Qualifying Features

A037 Cygnus columbianus bewickii; Bewick's swan (Non-breeding)
A038 Cygnus cygnus; Whooper swan (Non-breeding)
A050 Anas penelope; Eurasian wigeon (Non-breeding)
A051 Anas strepera; Gadwall (Breeding)
A052 Anas crecca; Eurasian teal (Non-breeding)
A053 Anas platyrhynchos; Mallard (Breeding)
A054 Anas acuta; Northern pintail (Non-breeding)
A055 Anas querquedula; Garganey (Breeding)
A056 Anas clypeata; Northern shoveler (Non-breeding)
A082 Circus cyaneus; Hen harrier (Non-breeding)
A151 Philomachus pugnax; Ruff (Breeding)
A156a Limosa limosa limosa; Black-tailed godwit (Breeding)
Waterbird assemblage
Breeding bird assemblage

The Wash SPA - Qualifying Features

A037 Cygnus columbianus bewickii; Bewick's swan (Non-breeding) A040 Anser brachyrhynchus; Pink-footed goose (Non-breeding) A046a Branta bernicla bernicla; Dark-bellied brent goose (Non-breeding) A048 Tadorna tadorna; Common shelduck (Non-breeding) A050 Anas penelope; Eurasian wigeon (Non-breeding) A051 Anas strepera; Gadwall (Non-breeding) A054 Anas acuta; Northern pintail (Non-breeding) A065 Melanitta nigra; Black (common) scoter (Non-breeding) A067 Bucephala clangula; Common goldeneye (Non-breeding) A130 Haematopus ostralegus; Eurasian oystercatcher (Non-breeding) A141 Pluvialis squatarola; Grey plover (Non-breeding) A143 Calidris canutus; Red knot (Non-breeding) A144 Calidris alba; Sanderling (Non-breeding) A149 Calidris alpina alpina; Dunlin (Non-breeding) A156 Limosa limosa islandica; Black-tailed godwit (Non-breeding) A157 Limosa lapponica; Bar-tailed godwit (Non-breeding) A160 Numenius arguata; Eurasian curlew (Non-breeding) A162 Tringa totanus; Common redshank (Non-breeding) A169 Arenaria interpres; Ruddy turnstone (Non-breeding) A193 Sterna hirundo; Common tern (Breeding) A195 Sterna albifrons; Little tern (Breeding) Waterbird assemblage

Breckland SAC - Qualifying Features

H2330. Inland dunes with open *Corynephorus* and *Agrostis* grasslands; Open grassland with grey-hair grass and common bent grass of inland dunes
H3150. Natural eutrophic lakes with *Magnopotamion* or *Hydrocharition*-type vegetation; Naturally nutrient-rich lakes or lochs which are often dominated by pondweed
H4030. European dry heaths
H6210. Semi-natural dry grasslands and scrubland facies: on calcareous substrates (*Festuco-Brometalia*); Dry grasslands and scrublands on chalk or limestone
H91E0. Alluvial forests with *Alnus glutinosa* and *Fraxinus excelsior* (*Alno-Padion, Alnion incanae, Salicion albae*); Alder woodland on floodplains
S1166. *Triturus cristatus*; Great crested newt

North Norfolk Coast SAC - Qualifying Features

H1150. Coastal lagoons

H1200 Detection algorith
H1220. Perennial vegetation of stony banks; Coastal shingle vegetation outside the reach of waves
H1420. Mediterranean and thermo-Atlantic halophilous scrubs (*Sarcocornetea fruticosi*);
Mediterranean saltmarsh scrub
H2110. Embryonic shifting dunes
H2120. Shifting dunes along the shoreline with *Ammophila arenaria* ("white dunes"); Shifting dunes
with marram
H2130. Fixed dunes with herbaceous vegetation ("grey dunes"); Dune grassland*
H2190. Humid dune slacks
S1355. Lutra lutra; Otter
S1395. Petalophyllum ralfsii; Petalwort

Norfolk Valley Fens SAC - Qualifying Features

H4010. Northern Atlantic wet heaths with *Erica tetralix*; Wet heathland with cross-leaved heath
H4030. European dry heaths
H6210. Semi-natural dry grasslands and scrubland facies: on calcareous substrates (*Festuco-Brometalia*); Dry grasslands and scrublands on chalk or limestone
H6410. *Molinia* meadows on calcareous, peaty or clayey-silt-laden soils (*Molinion caeruleae*); Purple moor-grass meadows
H7210. Calcareous fens with *Cladium mariscus* and species of the *Caricion davallianae*; Calcium-rich fen dominated by great fen sedge (saw sedge)
H7230. Alkaline fens; Calcium-rich springwater-fed fens
H91E0. Alluvial forests with *Alnus glutinosa* and *Fraxinus excelsior* (*Alno-Padion, Alnion incanae, Salicion albae*); Alder woodland on floodplains
S1014. *Vertigo angustior*; Narrow-mouthed whorl snail
S1016. *Vertigo moulinsiana*; Desmoulin`s whorl snail

Overstrand Cliffs SAC - Qualifying Features

H1230. Vegetated sea cliffs of the Atlantic and Baltic coasts

Paston Great Barn SAC - Qualifying Features

S1308. Barbastella barbastellus; Barbastelle bat

River Wensum SAC - Qualifying Features

H3260. Water courses of plain to montane levels with the *Ranunculion fluitantis* and *Callitricho-Batrachion* vegetation; Rivers with floating vegetation often dominated by water-crowfoot S1016. *Vertigo moulinsiana*; Desmoulin's whorl snail S1092. *Austropotamobius pallipes*; White-clawed (or Atlantic stream) crayfish S1096. *Lampetra planeri*; Brook lamprey S1163. *Cottus gobio*; Bullhead

The Broads SAC - Qualifying Features

H3140. Hard oligo-mesotrophic waters with benthic vegetation of *Chara* spp.; Calcium-rich nutrient-poor lakes, lochs and pools

H3150. Natural eutrophic lakes with *Magnopotamion* or *Hydrocharition*-type vegetation; Naturally nutrient-rich lakes or lochs which are often dominated by pondweed

H6410. *Molinia* meadows on calcareous, peaty or clayey-silt-laden soils (*Molinion caeruleae*); Purple moor-grass meadows

H7140. Transition mires and quaking bogs; Very wet mires often identified by an unstable `quaking` surface

H7210. Calcareous fens with *Cladium mariscus* and species of the *Caricion davallianae*; Calcium-rich fen dominated by great fen sedge (saw sedge)

H7230. Alkaline fens; Calcium-rich springwater-fed fens

H91E0. Alluvial forests with Alnus glutinosa and Fraxinus excelsior (Alno-Padion, Alnion incanae,

Salicion albae); Alder woodland on floodplains*

S1016. Vertigo moulinsiana; Desmoulin's whorl snail

S1355. Lutra lutra; Otter

S1903. Liparis loeselii; Fen orchid

S4056. Anisus vorticulus; Little whorlpool ram's-horn snail

Ouse Washes SAC - Qualifying Features

S1149. Cobitis taenia; Spined loach

Roydon Common and Dersingham Bog SAC – Qualifying Features

H4010. Northern Atlantic wet heaths with *Erica tetralix*; Wet heathland with cross-leaved heath H4030. European dry heaths H7150. Depressions on peat substrates of the *Rhynchosporion*

Haisborough, Hammond and Winterton SAC - Qualifying Features

H1110. Sandbanks which are slightly covered by sea water all the time; subtidal sandbanks H1170. Reefs

The Wash and North Norfolk Coast SAC - Qualifying Features

H1110. Sandbanks which are slightly covered by sea water all the time; Subtidal sandbanks
H1140. Mudflats and sandflats not covered by seawater at low tide; Intertidal mudflats and sandflats
H1150. Coastal lagoons*
H1160. Large shallow inlets and bays
H1170. Reefs
H1310. Salicornia and other annuals colonising mud and sand; Glasswort and other annuals
colonising mud and sand
H1330. Atlantic salt meadows (Glauco-Puccinellietalia maritimae)
H1420. Mediterranean and thermo-Atlantic halophilous scrubs (Sarcocornetea fruticosi);
Mediterranean saltmarsh scrub
S1355. Lutra lutra; Otter
S1365. Phoca vitulina; Common seal

Waveney and Little Ouse Valley Fens SAC - Qualifying Features

H6410. *Molinia* meadows on calcareous, peaty or clayey-silt-laden soils (*Molinion caeruleae*); Purple moor-grass meadows H7210. Calcareous fens with *Cladium mariscus* and species of the *Caricion davallianae* S1016. *Vertigo moulinsiana*; Desmoulin's whorl snail

Winterton – Horsey Dunes SAC - Qualifying Features

H2150. Atlantic decalcified fixed dunes (*Calluno-Ulicetea*)* H2190. Humid dune slacks H2110. Embryonic shifting dunes H2120. Shifting dunes along the shoreline with *Ammophila arenaria* ("white dunes") (shifting dunes with marram).

Outer Thames Estuary SPA - Qualifying Features

A001. *Gavia stellata;* Red-throated Diver A195. *Sterna albifrons;* Little tern A193. *Sterna hirundo;* Common tern

Breydon Water Ramsar - criteria for designation

Criterion 5: The site is internationally important waterfowl assemblage. Criterion 6: Over winter, the site regularly supports internationally important numbers of: Bewick's swan and lapwing (see Table below)

Breydon Water Ramsar Qualifying Features

Criterion 6	Breeding	Over winter	Passage
Bewick's Swan Cygnus columbianus		х	
Lawping Vanellus vanellus		х	
Noteworthy: White-fronted Goose, Te	eal, Pintail, Avo	cet, Ruff, Whimbrel,	Greenshank, Common
Tern.			

Broadland Ramsar - criteria for designation

Criterion 2: The site supports a number of rare species and habitats within the biogeographical zone context, including the following Habitats Directive Annex I features:

- H7210 Calcareous fens with *Cladium mariscus* and species of the *Caricion davallianae;*
- Calcium-rich fen dominated by great fen sedge (saw sedge);
- H7230 Alkaline fens Calcium-rich springwater-fed fens;
- H91E0 Alluvial forests with *Alnus glutinosa* and *Fraxinus excelsior* (*Alno-Padion*, *Alnionincanae*, *Salicion albae*) and Alder woodland on floodplains.

It includes also the Annex II species: S1016 *Vertigo moulinsiana* Desmoulin's whorl snail; S1355 *Lutra lutra* Otter; S1903 *Liparis loeselii* Fen orchid. The site supports outstanding assemblages of rare plants and invertebrates including nine British Red Data Book plants and 136 British Red Data Book invertebrates.

Criterion 6: The site supports species/populations at levels of international importance (see Table below).

Criterion 6	Breeding	Over winter	Passage
Bewick's Swan Cygnus columbianus	;	Х	
Wigeon Anas penelope		х	
Gadwall Anas strepera		х	
Shoveler Anas clypeata		х	
Noteworthy: Bean Goose (fabalis),	White-fronted Go	ose (<i>albifrons</i>), Teal, F	ochard, Smew,
Cormorant (carbo), Bittern, Marsh	Harrier, Hen Harri	er, Water Rail, Coot, F	Ruff.

Broadland Ramsar Qualifying Features

Ouse Washes Ramsar - criteria for designation

Criterion 1: The site is one of the most extensive areas of seasonally-flooded washland of its type in Britain.

Criterion 2: The site supports several nationally scarce plants and relict fenland fauna, including the British Red Data Book species The Scarce Chaser dragonfly *Libellula fulva* and the riffle beetle *Oulimnius major*. The site also supports a diverse assemblage of nationally rare breeding waterfowl associated with seasonally-flooding wet grassland.

Criterion 5: assemblages of waterfowl of international importance.

Criterion 6: The site supports species/populations at levels of international importance (see Table below).

Criterion 6	Breeding	Over winter	Passage		
Bewick's Swan Cygnus		х			
columbianus bewickii					
Whooper Swan Cygnus cygn	us	х			
Wigeon Anas penelope		х			
Pintail Anas acuta		х			
Teal Anas crecca					
Gadwall Anas strepera					
Shoveler Anas clypeata					
Noteworthy: Mute Swan, Po	chard and th	e Black-tailed God	wit.		

North Norfolk Coast Ramsar - criteria for designation

Criterion 1: The site is one of the largest expanses of undeveloped coastal habitat of its type in Europe. It is a particularly good example of a marshland coast with intertidal sand and mud, saltmarshes, shingle banks and sand dunes. There are a series of brackish-water lagoons and extensive areas of freshwater grazing marsh and reed beds.

Criterion 2: Supports at least three British Red Data Book and nine nationally scarce vascular plants, one British Red Data Book lichen and 38 British Red Data Book invertebrates.

Criterion 5: The site supports waterfowl assemblages of international importance.

Criterion 6: The site supports species/populations at levels of international importance (see Table below).

Criterion 6	Breeding	Over winter	Passage
Pink-footed Goose Anser brachyrhynchus		Х	
Brent Goose (bernicla) Branta bernicla		Х	
Wigeon Anas penelope		Х	
Pintail Anas acuta		Х	
Knot (<i>islandica</i>) <i>Calidris canuta</i>			х
Little Tern Sternula albifrons	х		
Sandwich Tern Sterna sandvicensis	х		
Common Tern Sterna hirundo	х		

North Norfolk Coast Ramsar Qualifying Features

Noteworthy:

White-fronted Goose (*albifrons*), Shelduck, Gadwall, Teal, Shoveler, Common Scoter (*nigra*), Velvet Scoter, Red-breasted Merganser, Cormorant (*carbo*), Bittern, Little Egret, Marsh Harrier, Water Rail, Oystercatcher, Golden Plover (*apricaria/altifrons*), Grey Plover, Ruff, Black-tailed Godwit (*islandica*), Whimbrel, Curlew, Spotted Redshank, Redshank, Greenshank, Turnstone, Black-headed Gull, Mediterranean Gull, Roseate Tern.

The Wash Ramsar - criteria for designation

Criterion 1: The Wash comprises very extensive saltmarshes, major intertidal banks of sand and mud, shallow water and deep channels.

Criterion 3: The site is important for the inter-relationship between its various components including saltmarshes, intertidal sand and mud flats and the estuarine waters. The saltmarshes and the plankton in the estuarine water provide a primary source of organic material which, together with other organic matter, forms the basis for the high productivity of the estuary.

Criterion 5: The site classifies under this criterium due to the waterfowl assemblages of international importance.

Criterion 6: The site is important for the presence of several bird species/populations occurring at levels of international importance. This includes the species: oystercatcher, Haematopus ostralegus ostralegus; grey plover, Pluvialis squatarola; knot, Calidris canutus islandica; sanderling, Calidris alba; curlew, Numenius arquata arquata; redshank, Tringa totanus totanus; pink-footed goose, Anser brachyrhynchus; dark-bellied brent goose, Branta bernicla bernicla; shelduck, Tadorna tadorna; pintail, Anas acuta; dunlin, Calidris alpina alpine, and the bar-tailed godwit, Limosa lapponica lapponica.

Redgrave and South Lopham Fens Ramsar - criteria for designation

Criterion 1: The site is an extensive example of spring-fed lowland base-rich valley, remarkable for its lack of fragmentation.

Criterion 2: The site supports many rare and scarce invertebrates, including a population of the fen raft spider *Dolomedes plantarius*.

Criterion 3: The site supports many rare and scarce invertebrates, including a population of the fen raft spider *Dolomedes plantarius*. The diversity of the site is due to the lateral and longitudinal zonation of the vegetation types characteristic of valley mires.

Roydon Common Ramsar - criteria for designation

Criterion 1: The site is the most extensive example of valley mire-heathland biotope within East Anglia. It is a mixed valley mire holding vegetation communities which reflect the influence of both base-poor and base-rich water.

Criterion 3: the vegetation communities in this area have restricted distribution within Britain. The site also supports a number of acidophililc invertebrates outside their normal geographic range and six British Red data Book invertebrates.

Dersingham Bog Ramsar - criteria for designation

Criterion 2: Supports an important assemblage of invertebrates, nine British Red Data Book species have been recorded.

Appendix B – Maps of designated sites, Hydrological Catchments, and Sites of Special Scientific Interest Impact Risk Zones

Legend Special Protection Area (SPA) Special Area of Conservation (SAC) Site of Special Scientific Interest (SSSI) Ramsar sites Hydrological catchments Initial Consultation Mineral Sites

Suitable for Allocation

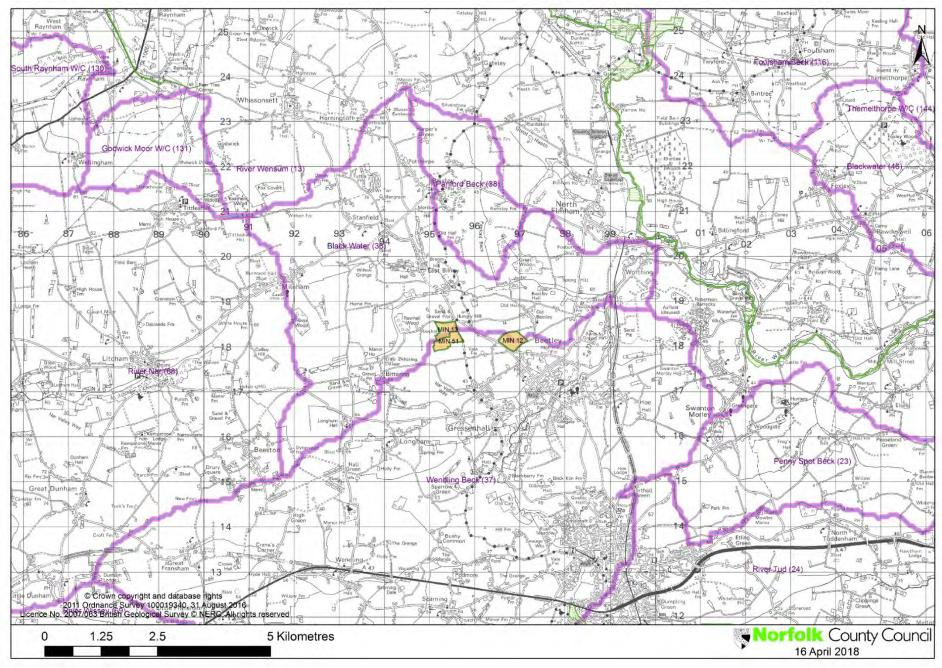
SSSI Impact Risk Zones

Oil & gas exploration/extraction.

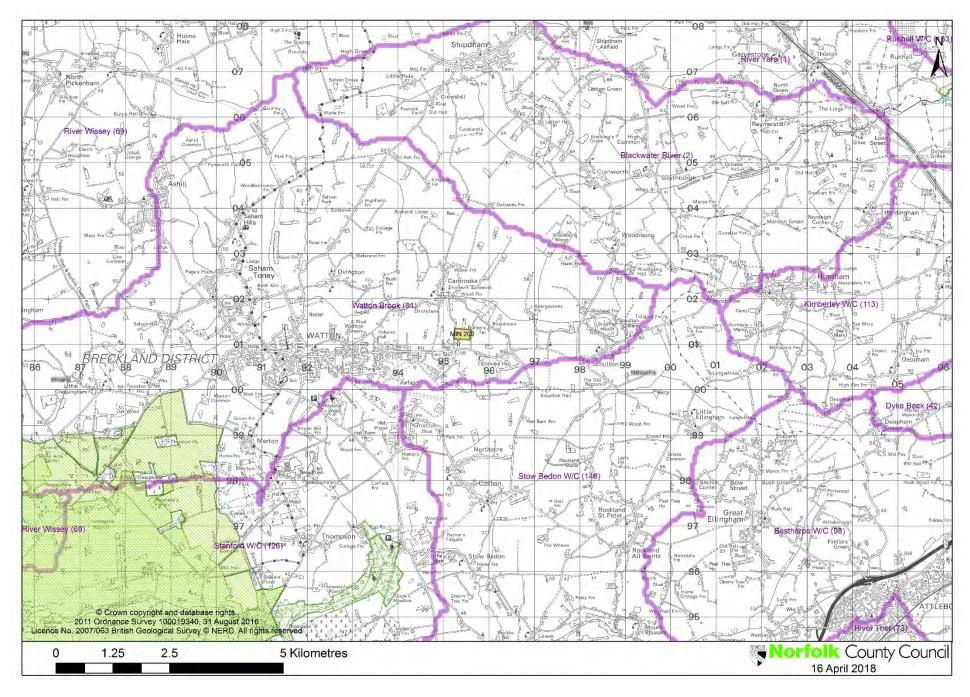
Planning applications for quarries, including: new proposals, Review of Minerals Permissions (ROMP), extensions, variations to conditions etc. Oil & gas exploration/extraction.

Planning applications for quarries: new proposals or extensions, outside or extending outside existing settlements/urban areas affecting greenspace, farmland or semi natural habitats. Oil & gas exploration/extraction.

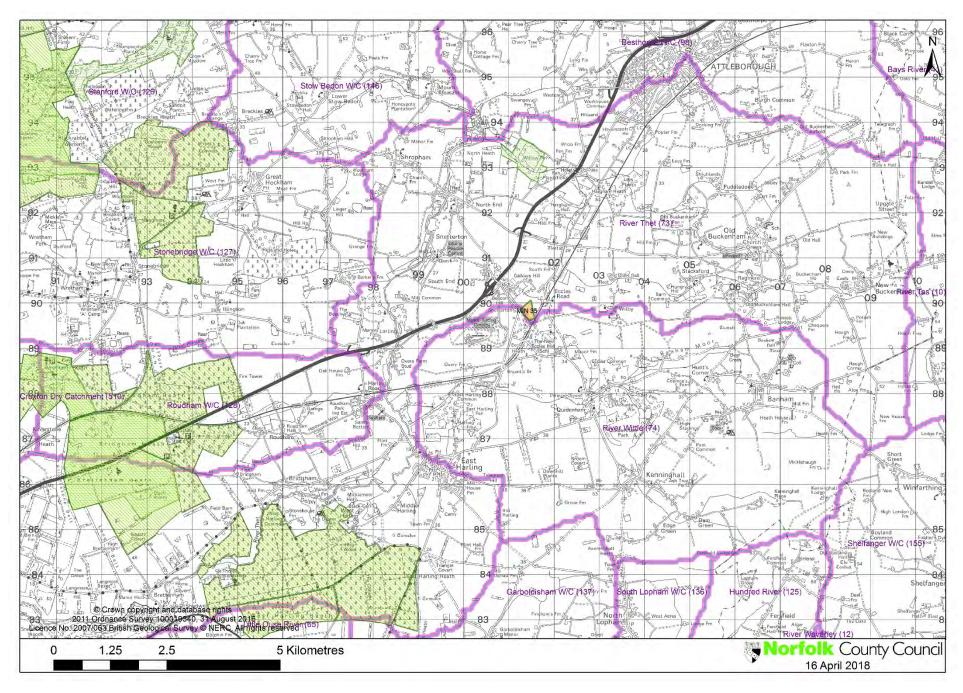
Part 1 – designated sites and hydrological catchments



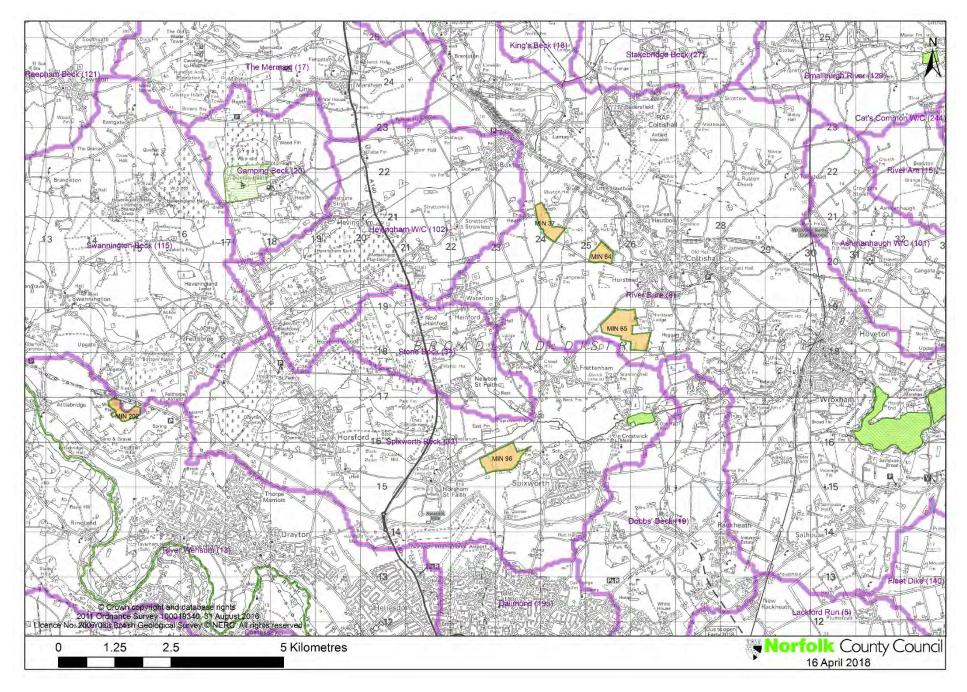
Breckland – MIN 12, MIN 13 and MIN 51



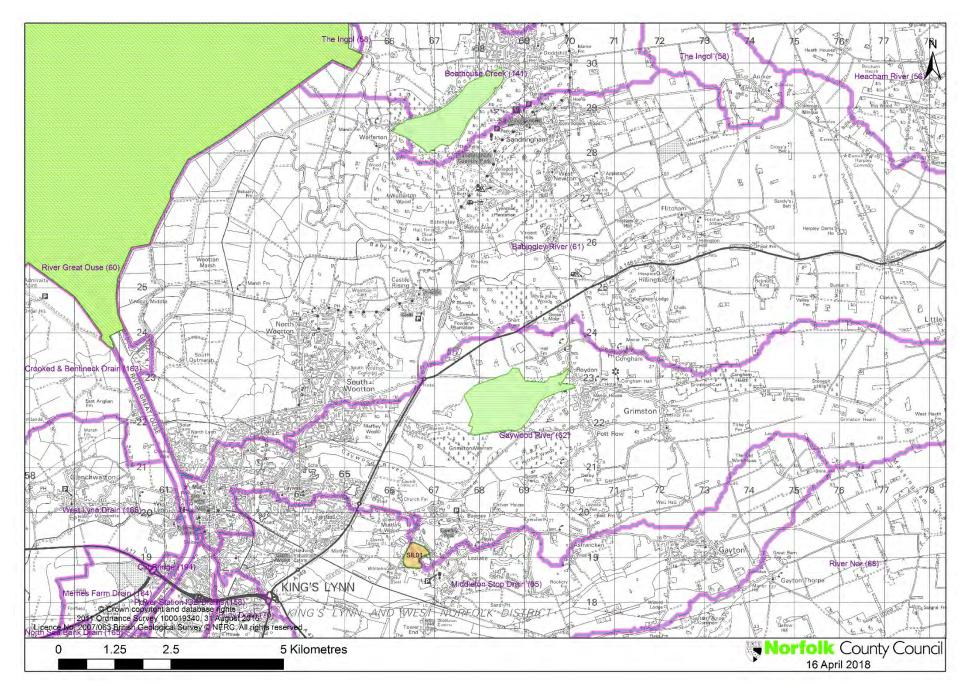
Breckland – MIN 200



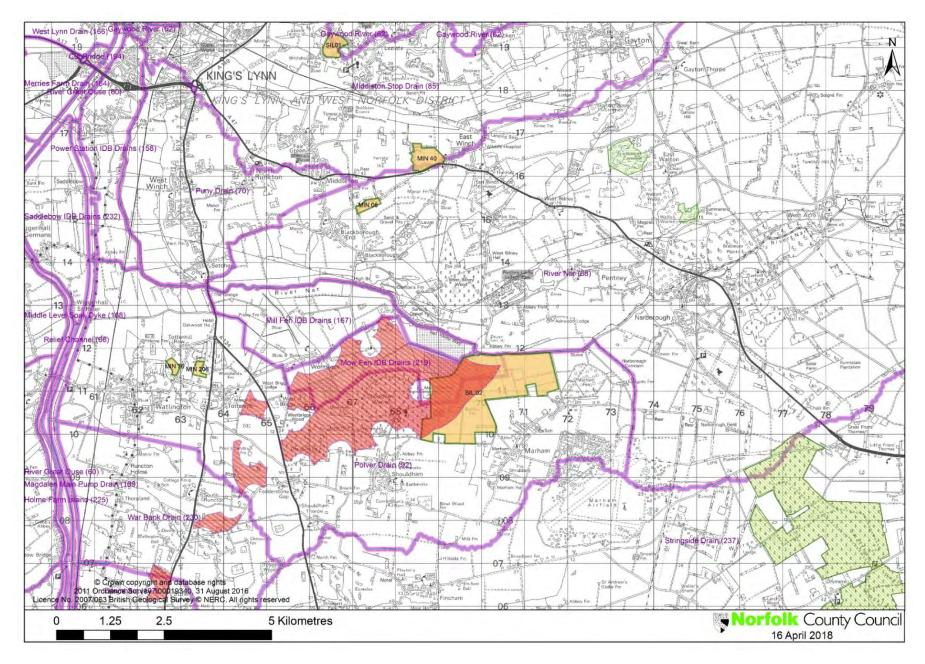
Breckland – MIN 35



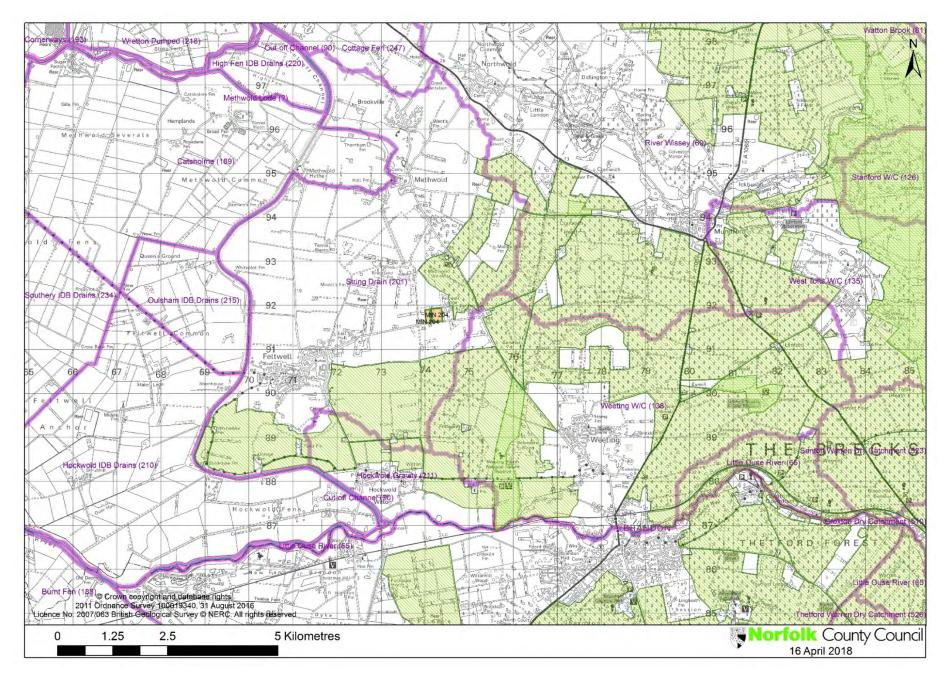
Broadland – MIN 37, MIN 64, MIN 65, MIN 96, MIN 202



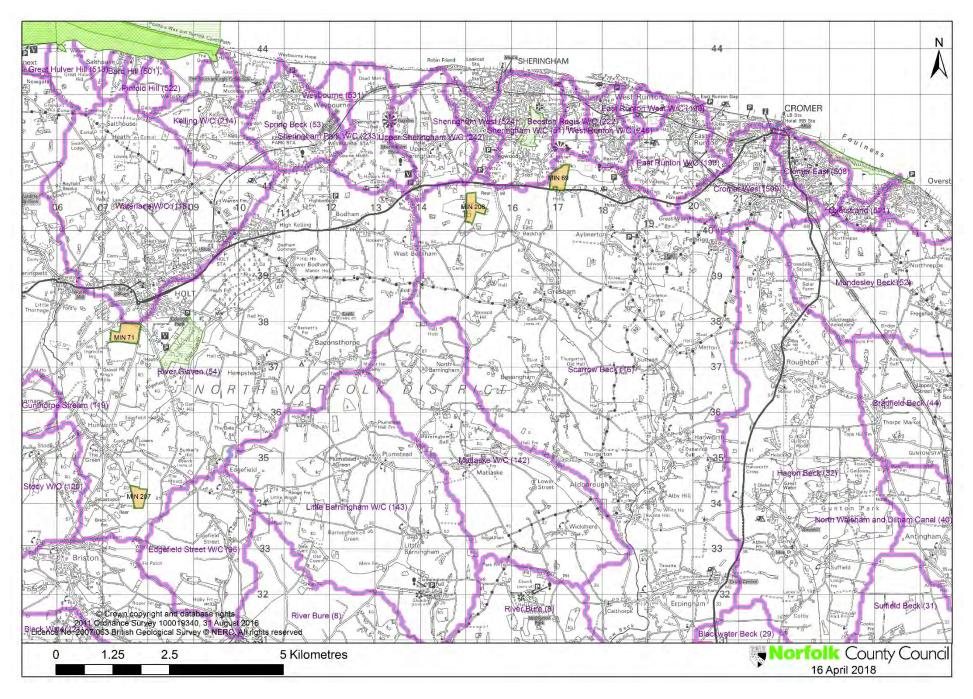
King's Lynn and West Norfolk - SIL 01



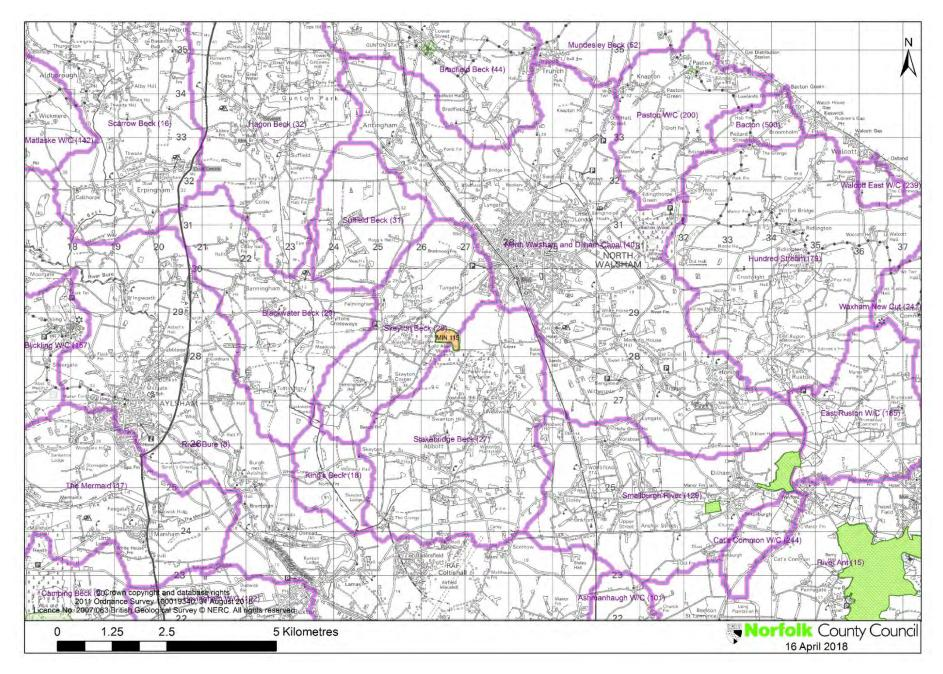
King's Lynn and West Norfolk – MIN 06, MIN 40, MIN 76, MIN 206, SIL 01, SIL 02, Areas of Search



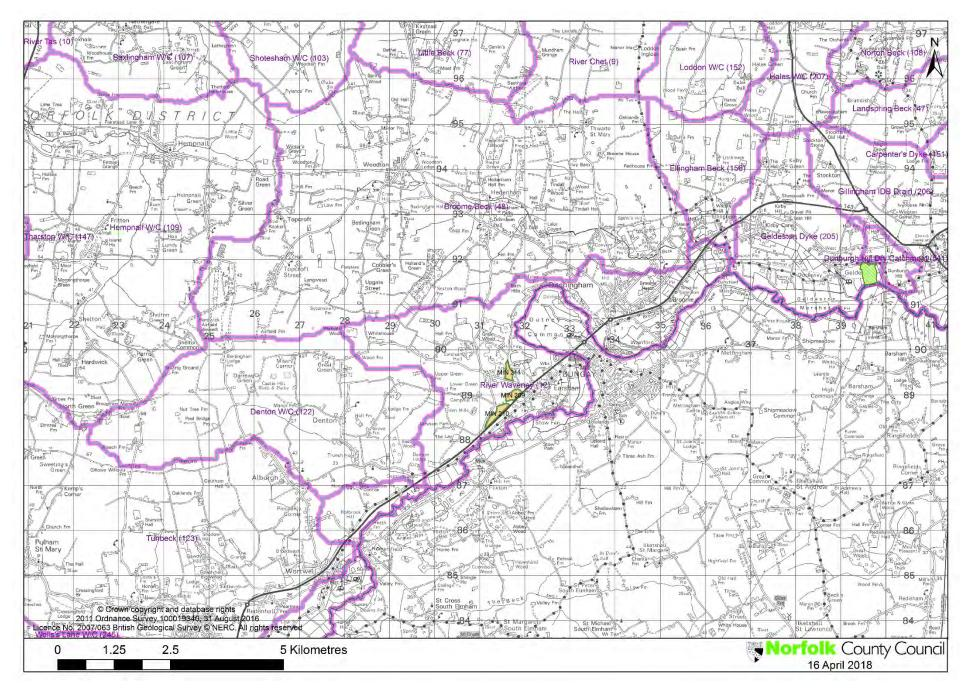
King's Lynn and West Norfolk – MIN 204



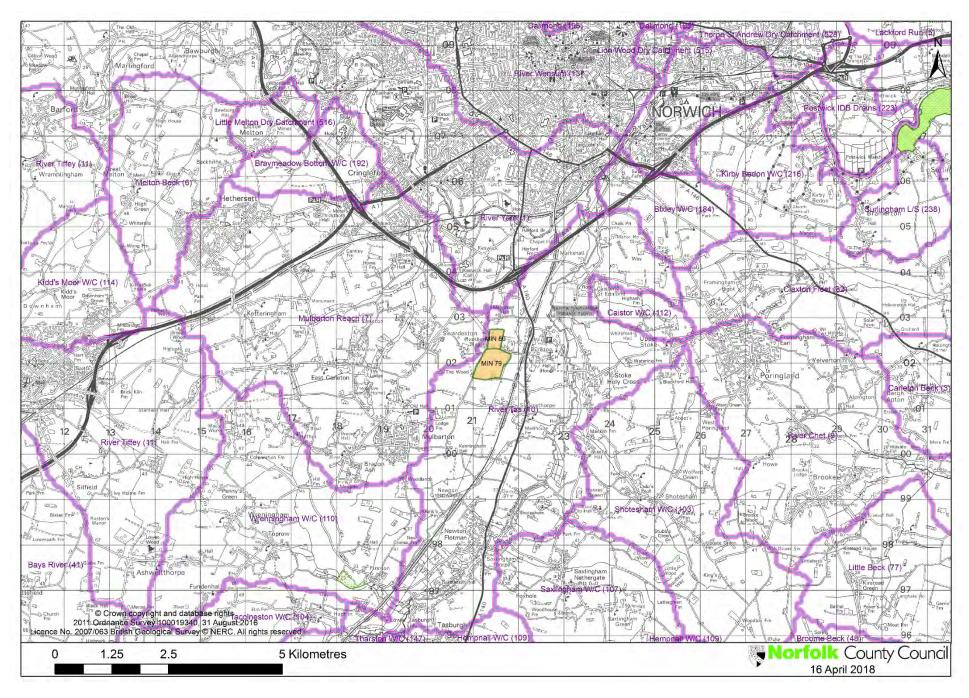
North Norfolk – MIN 69, MIN 71, MIN 207, MIN 208



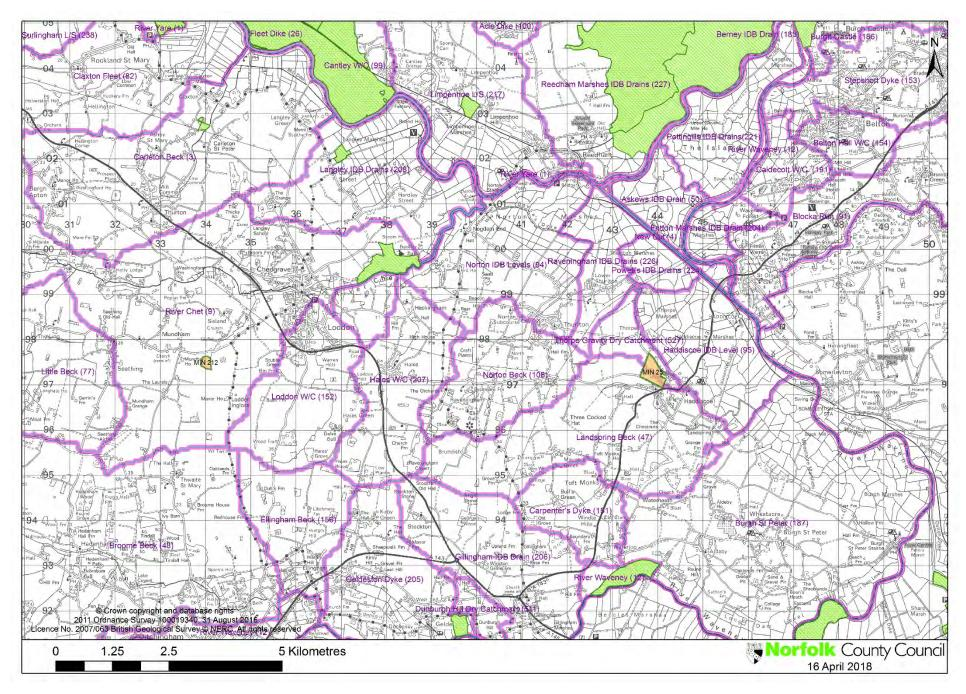
North Norfolk – MIN 115



South Norfolk – MIN 209, MIN 210, MIN 211

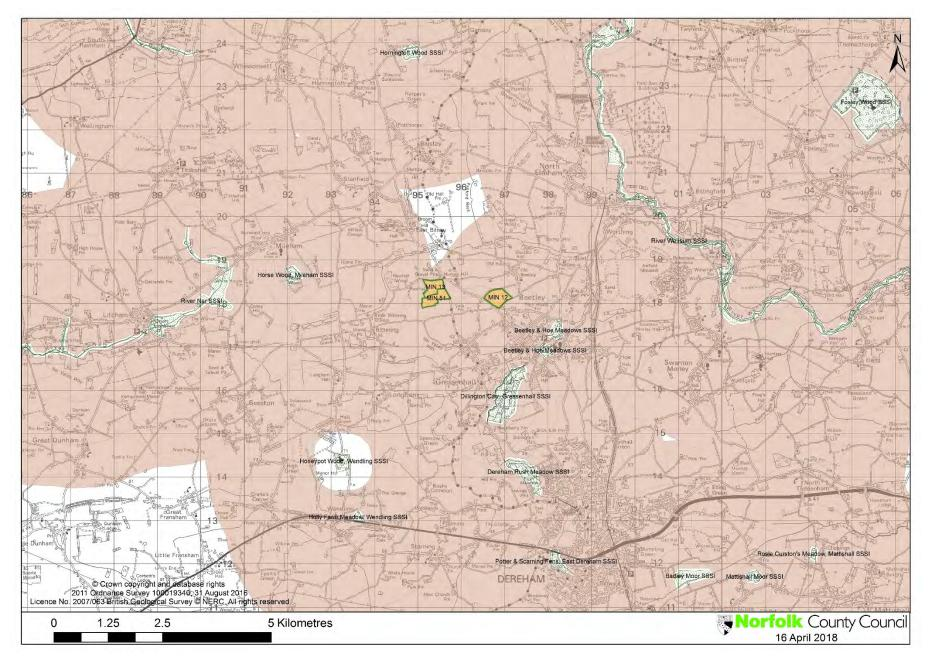


South Norfolk – MIN 79, MIN 80

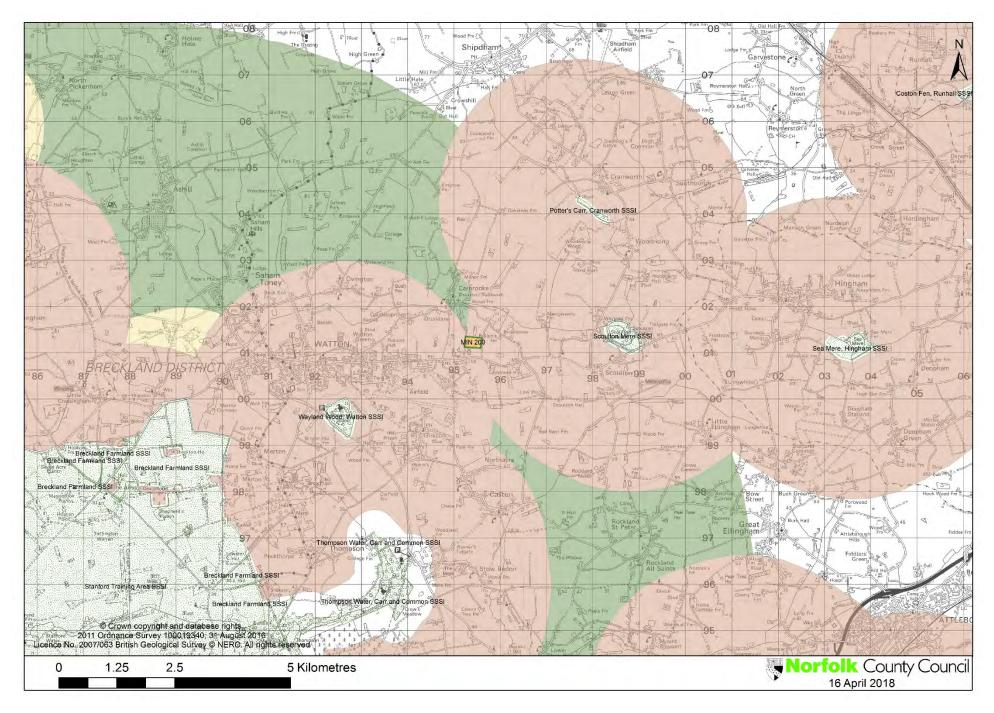


South Norfolk - MIN 25, MIN 212

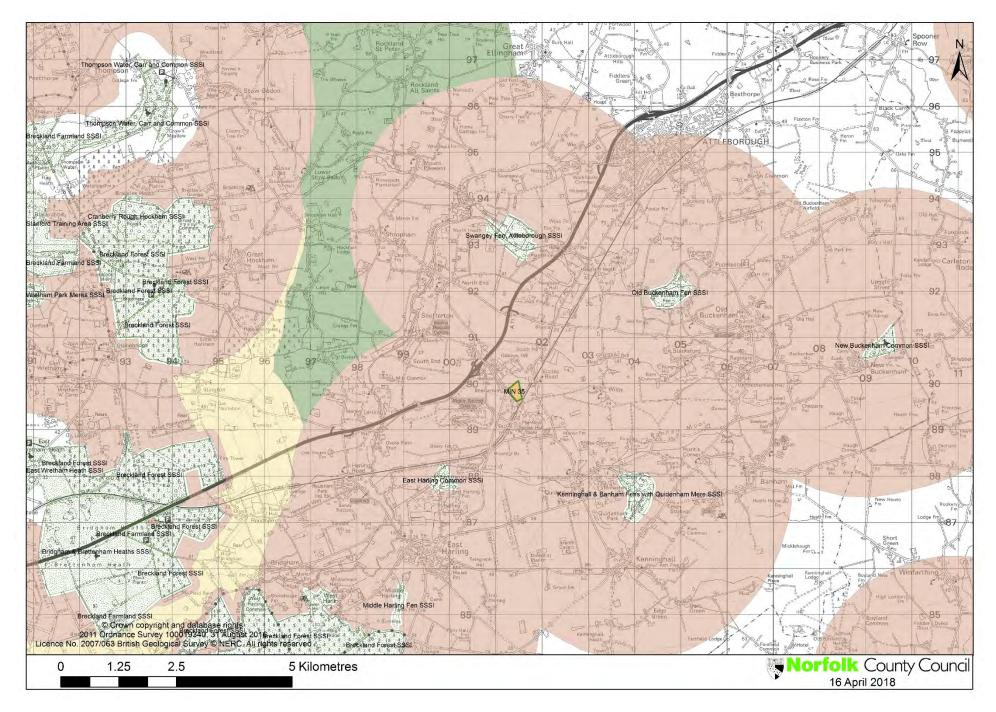
Part 2 – Site of Special Scientific Interest Impact Risk Zones



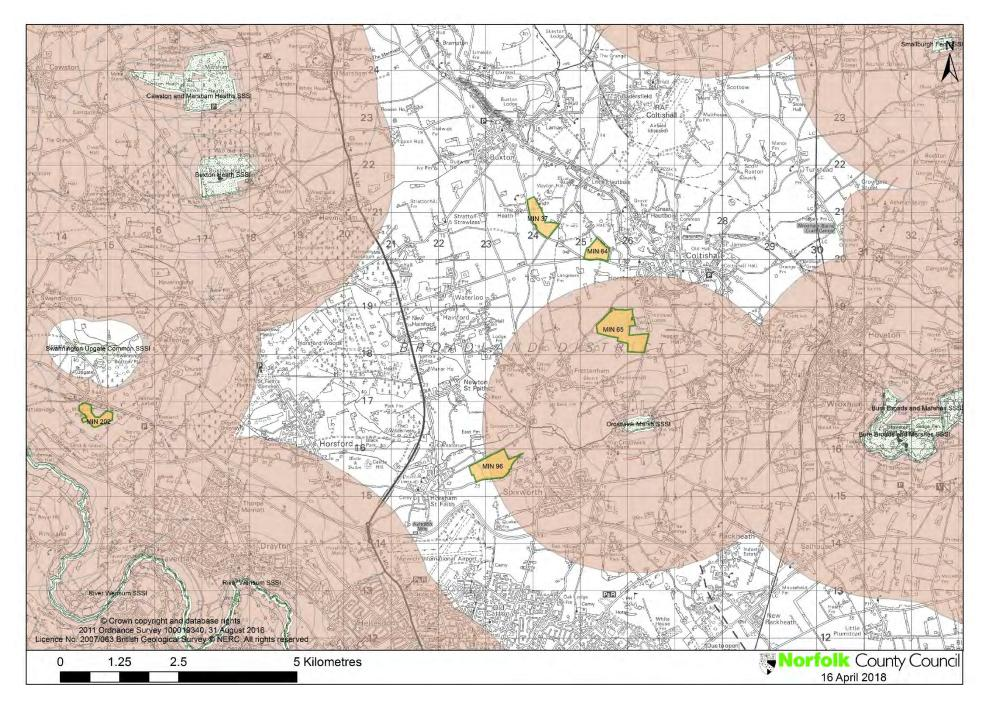
Breckland – MIN 12, MIN 13 and MIN 51



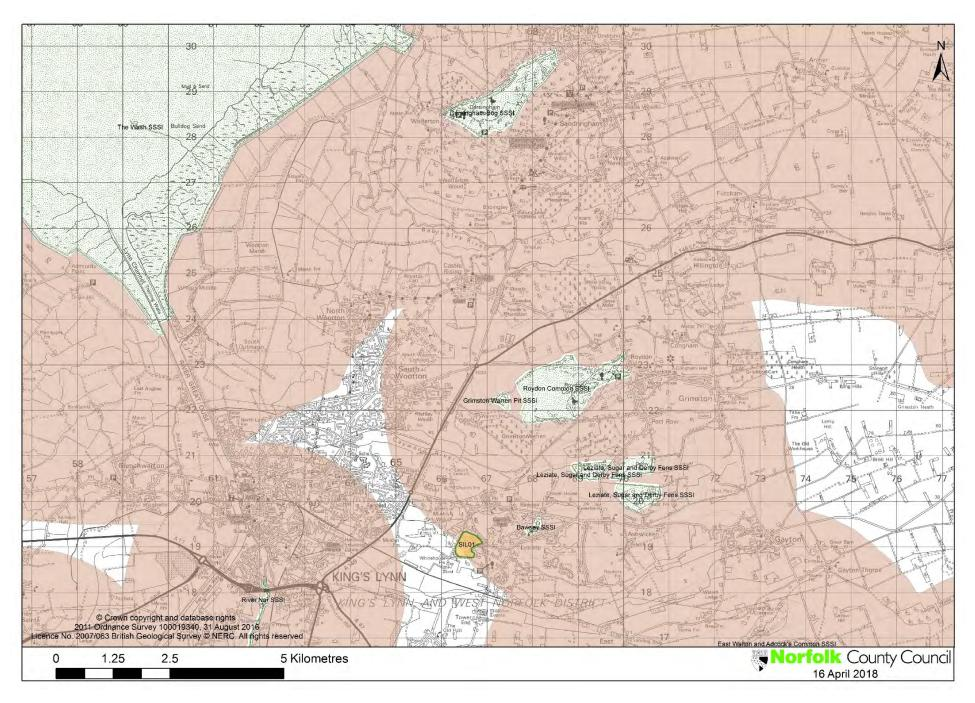
Breckland – MIN 200



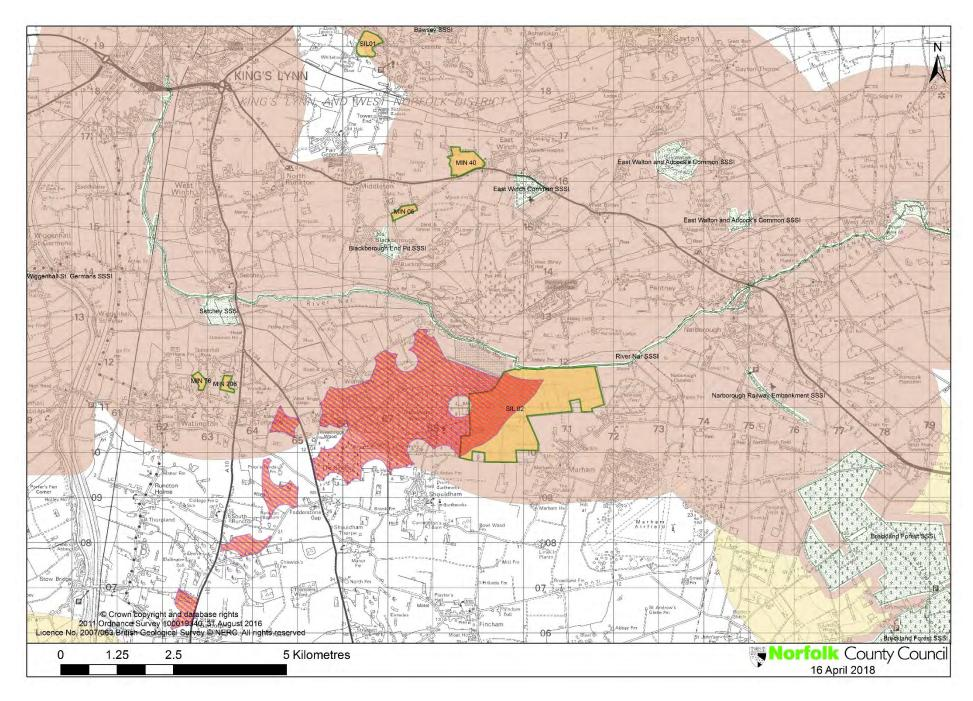
Breckland – MIN 35



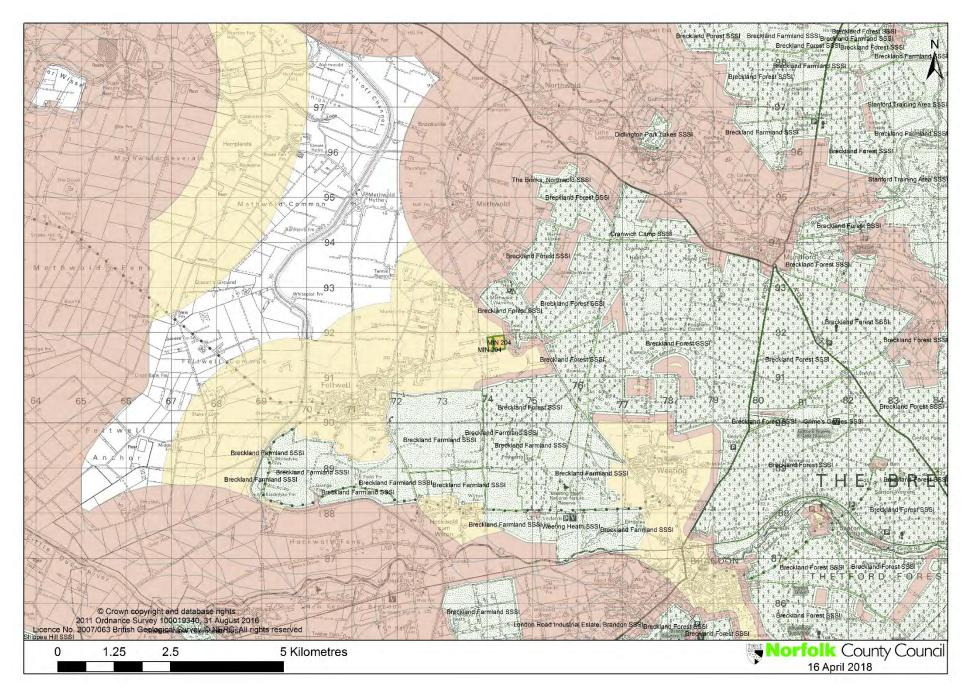
Broadland – MIN 37, MIN 64, MIN 65, MIN 96, MIN 202



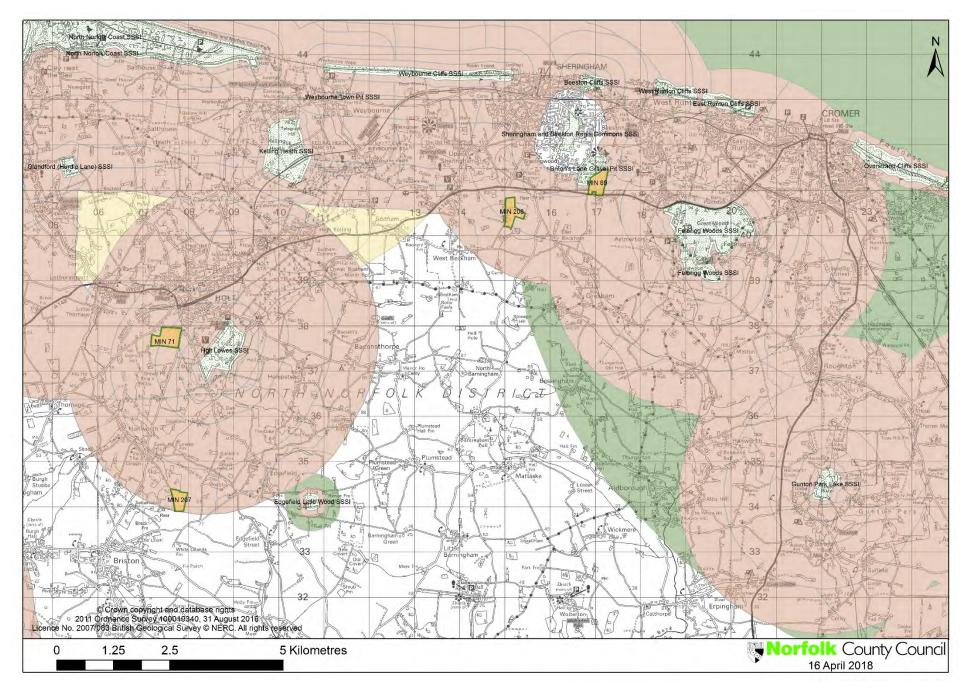
King's Lynn and West Norfolk - SIL 01



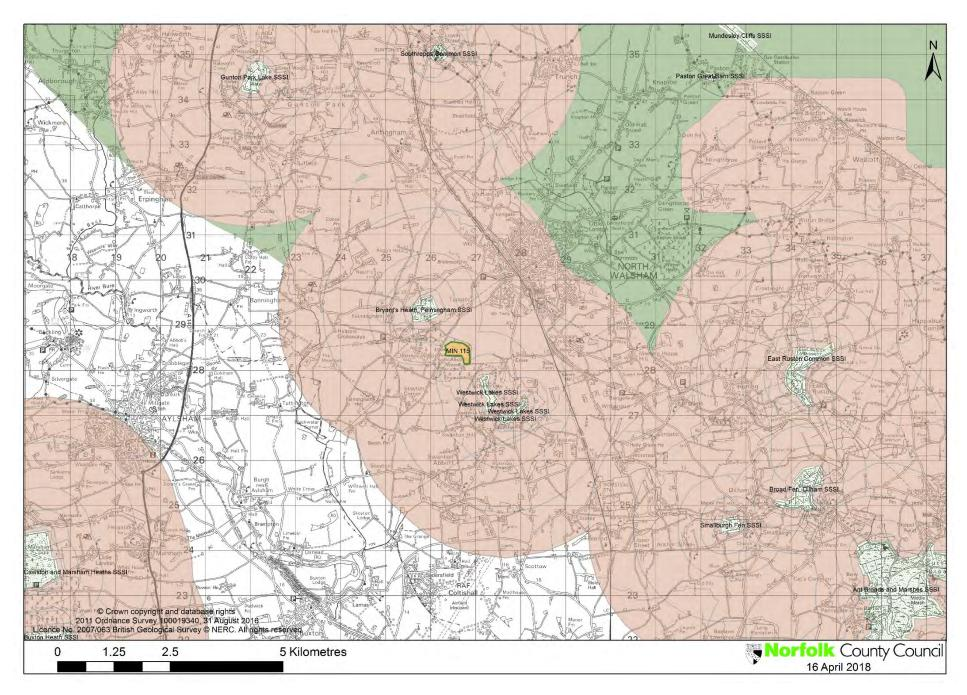
King's Lynn and West Norfolk – MIN 06, MIN 40, MIN 76, MIN 206, SIL 01, SIL 02, Areas of Search



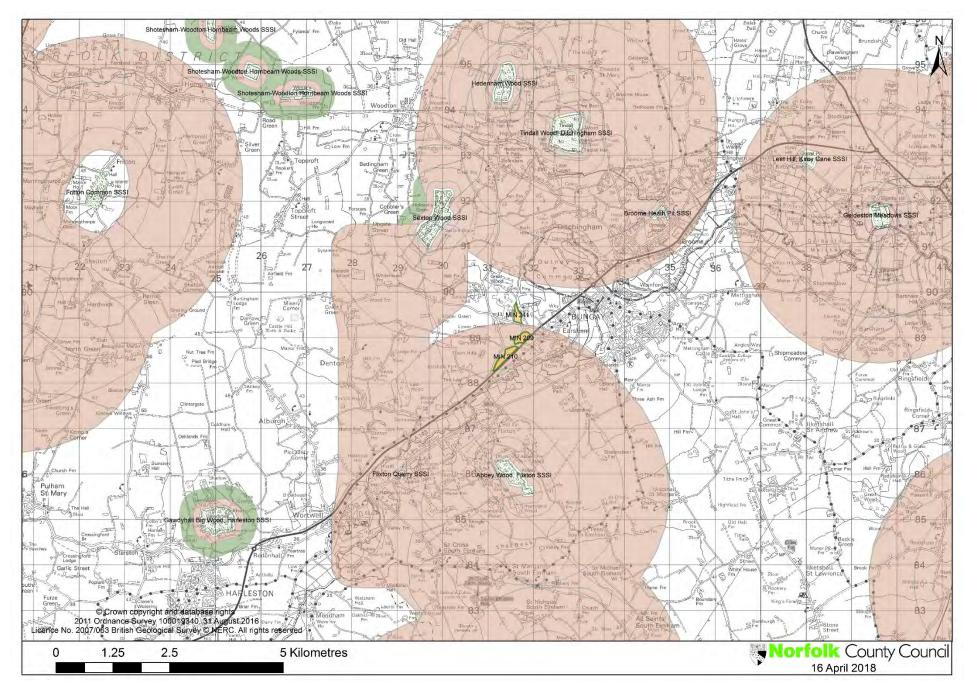
King's Lynn and West Norfolk – MIN 204



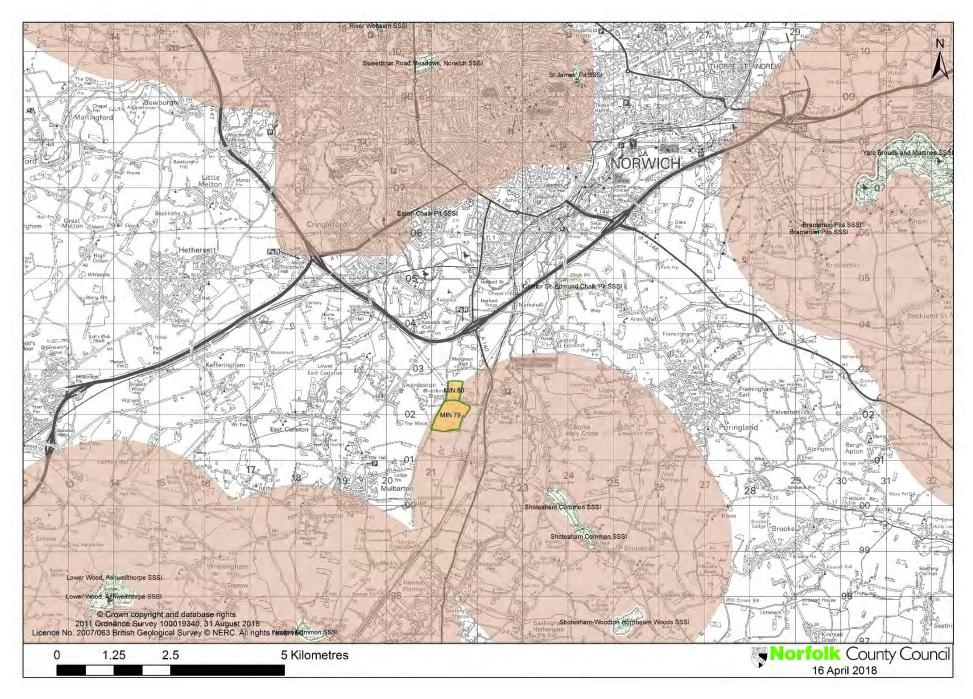
North Norfolk - MIN 69, MIN 71, MIN 207, MIN 208



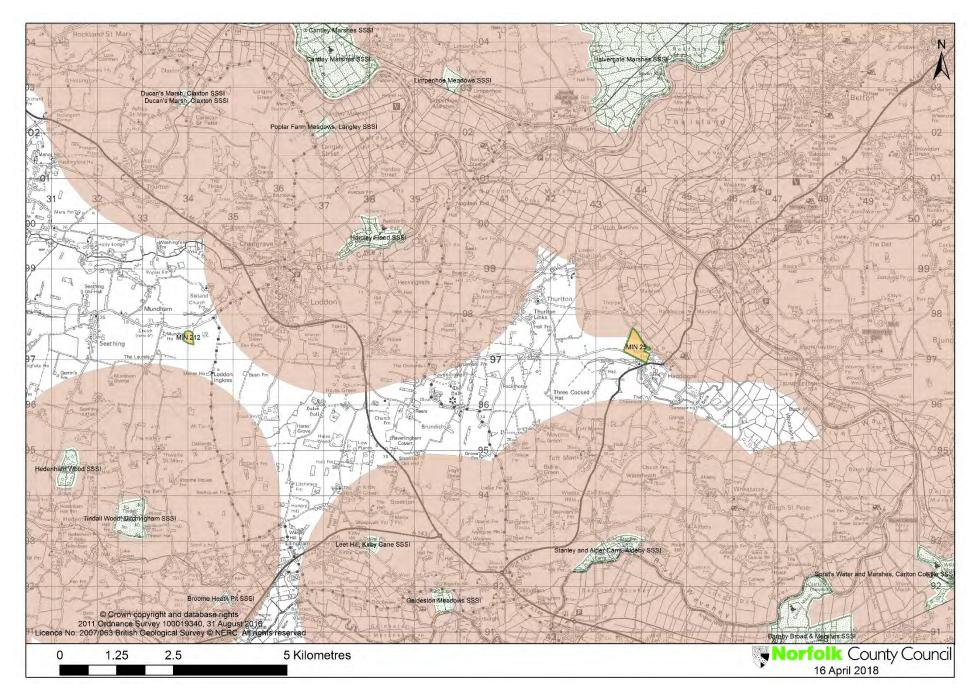
North Norfolk – MIN 115



South Norfolk – MIN 209, MIN 210, MIN 211



South Norfolk – MIN 79, MIN 80



South Norfolk – MIN 25, MIN 212